

**NOTICE!!**

**These documents have been scanned!**

**Do not place un-scanned documents beneath this notice!**

**Do not remove this notice from this file!**

GPO Jacket No. 560-102  
Print Order 61540  
Rise Business Services, LLC  
Job=AZ15 5/1/2019



Box Number= AZ15014



Claim Begin-End: AMC439821-AMC439829

1 Initial Receipt



AZ15014-8

AMC439776-AMC440076



**United States Department of the Interior**  
**Bureau of Land Management**  
 DIV OF LANDS, MINRLS & ENERGY  
 ONE N CENTRAL AVE  
 PHOENIX, AZ 85004 -4427  
 Phone: 602-417-9200

Receipt

No: 3669590

<b>Transaction #:</b> 3773862	
<b>Date of Transaction:</b> 09/30/2016	
CUSTOMER:	
	KELLY S WHITLOCK PO BOX 1117 DRAIN,OR 97435-1117 US

**ENTERED**  
 OCT - 5 2016  
 BY: 

LINE #	QTY	DESCRIPTION	REMARKS	UNIT PRICE	TOTAL
1	9.00	LOCATABLE MINERALS / MINING CLAIMS-NEW,UNADJUD, ONE OR MORE AUTH NOS / NEW MINING CLAIM PROCESSING FEE <b>CASES:</b> AMC439821/\$20.00, AMC439822/\$20.00, AMC439823/\$20.00, AMC439824/\$20.00, AMC439825/\$20.00, AMC439826/\$20.00, AMC439827/\$20.00, AMC439828/\$20.00, AMC439829/\$20.00		- n/a -	180.00
2	9.00	LOCATABLE MINERALS / MINING CLAIMS-NEW,UNADJUD, ONE OR MORE AUTH NOS / NEW MINING CLAIMS LOCATION FEE <b>CASES:</b> AMC439821/\$37.00, AMC439822/\$37.00, AMC439823/\$37.00, AMC439824/\$37.00, AMC439825/\$37.00, AMC439826/\$37.00, AMC439827/\$37.00, AMC439828/\$37.00, AMC439829/\$37.00		- n/a -	333.00
3	9.00	LOCATABLE MINERALS / MINING CLAIMS-NEW,UNADJUD, ONE OR MORE AUTH NOS / NEW MINING CLAIMS MAINTENANCE FEE <b>CASES:</b> AMC439821/\$155.00, AMC439822/\$155.00, AMC439823/\$155.00, AMC439824/\$155.00, AMC439825/\$155.00, AMC439826/\$155.00, AMC439827/\$155.00, AMC439828/\$155.00, AMC439829/\$155.00		- n/a -	1395.00
<b>TOTAL:</b>					<b>\$1,908.00</b>

PAYMENT INFORMATION			
1	AMOUNT:	1908.00	POSTMARKED: 09/28/2016
	TYPE:	CHECK	RECEIVED: 09/29/2016

CHECK NO:	5264
NAME:	WHITLOCK, KELLY S PO BOX 1117 DRAIN OR 97435-1117 US

REMARKS

This receipt was generated by the automated BLM Collections and Billing System and is a paper representation of a portion of the official electronic record contained therein.

**NOTICE!!**

**These documents have been scanned!**

**Do not place un-scanned documents beneath this notice!**

**Do not remove this notice from this file!**

GPO Jacket No. 560-102  
Print Order 61540  
Rise Business Services, LLC  
Job=AZ15 5/1/2019



Box Number= AZ15014



Claim Begin-End: AMC439821-AMC439829

2 Correspondence



AZ15014-8

AMC439776-AMC440076



# United States Department of the Interior

BUREAU OF LAND MANAGEMENT

Arizona State Office

One North Central Avenue, Suite 800

Phoenix, Arizona 85004-4427

[www.blm.gov/az/](http://www.blm.gov/az/)



OCT 14 2020

In Reply Refer To:  
3800 (9200) RM  
AMC439821

CERTIFIED MAIL - RETURN RECEIPT REQUESTED No. 9214 8901 9403 8322 5889 74

## DECISION

KELLY S WHITLOCK : This Decision Affects Those Claims  
PO BOX 1117 : Shown in the Block Below.  
DRAIN, OR 97435-1117 :

---

AMC439821 - AMC439829  
MORNING STAR #1 - MORNING STAR #9

---

### MINING CLAIM(S) DECLARED FORFEIT

The mining claim(s) listed above has/have been declared forfeit for failure to timely file the required maintenance fee payment or small miner's maintenance fee waiver (waiver) on or before September 1, 2020.

Claimants are required to pay an annual non-refundable maintenance fee of \$165 per 20 acres or portion thereof, or submit a waiver, on or before September 1 of each year. There is no grace period and late filings cannot be accepted. These requirements were established by 30 U.S.C. 28f-1, as amended, and 43 Code of Federal Regulations (CFR) 3834 and 3835.

Our records show that we did receive a maintenance fee payment for the above listed mining claim(s); however your document was postmarked and/or received after September 1, 2020. Therefore, the claim(s) are forfeit. The maintenance fee that was received late will be refunded at the conclusion of the 30 days appeal period.

Effective October 1, 2018, Tax Identification Numbers (TINs) and Automatic Clearing House (ACH) information are required for refunds over \$200. Enclosed is SF 3381, ACH

Vendor/Miscellaneous Payment Enrollment Form, along with the instructions for completing the form. In order for us to process the refund, please complete the form and return it to this office.

### **Reclamation Requirements**

This decision does not relieve you of the liability for reclamation of all areas disturbed by your activities on lands covered by the subject mining claim(s) and/or site(s). After you complete the reclamation, you must notify the authorized officer of the appropriate surface managing agency so that the authorized officer may conduct a final site inspection and determine whether you may be released from liability. If you fail to reclaim the land to the satisfaction of the authorized officer, the surface management agency may cite you for noncompliance under its surface management regulations.

For land administered by the Bureau of Land Management (BLM), if you fail to reclaim the land to the satisfaction of the authorized officer as required in 43 CFR Subpart 3809, BLM will issue an order of noncompliance under 43 CFR 3809.601(a). If you fail to comply with the noncompliance order, BLM may take further action under 43 CFR 3809.604. Failure to conduct reclamation is a prohibited act that may subject you to criminal penalties. See 43 CFR 3809.605(h) and 43 CFR 3809.700.

### **Appeal Procedures**

This decision may be appealed to the Interior Board of Land Appeals, Office of the Secretary, in accordance with the regulations contained in 43 CFR, Part 4, and the enclosed Form 1842-1. If an appeal is taken, your notice of appeal must be filed in this office (at the above address) within 30 days from receipt of this decision. The appellant has the burden of showing that the decision appealed from is in error.

If you wish to file a petition pursuant to regulation 43 CFR 4.21 (58 FR 4939, January 19, 1993) for a stay of the effectiveness of this decision during the time that your appeal is being reviewed by the Board, the petition for a stay must accompany your notice of appeal. A petition for a stay is required to show sufficient justification based on the standards listed below. Copies of the notice of appeal and petition for a stay must also be submitted to each party named in this decision and to the Interior Board of Land Appeals and to the appropriate Office of the Solicitor (see 43 CFR 4.413) at the same time the original documents are filed with this office. If you request a stay, you have the burden of proof to demonstrate that a stay should be granted.

### **Standards for Obtaining a Stay**

Except as otherwise provided by law or other pertinent regulation, a petition for a stay of a decision pending appeal shall show sufficient justification based on the following standards:

- (1) The relative harm to the parties if the stay is granted or denied,
- (2) The likelihood of the appellant's success on the merits,
- (3) The likelihood of immediate and irreparable harm if the stay is not granted, and
- (4) Whether the public interest favors granting the stay.

Please include your AMC serial number(s) on all correspondence. If additional information is required, please call RéAnn Myers at 602-417-9413.



For

Amy F. DePestel  
Supervisory Land Law Examiner  
Lands, Minerals and Energy Division

Enclosure



Date Produced: 10/26/2020

ConnectSuite Inc.:

The following is the delivery information for Certified Mail™/RRE item number 9214 8901 9403 8322 5889 74. Our records indicate that this item was delivered on 10/22/2020 at 11:56 a.m. in DRAIN, OR 97435. The scanned image of the recipient information is provided below.

Signature of Recipient :

*Kelly Whitlock*  
*Kelly Whitlock*

Address of Recipient :

**PO BOX 1117**  
**DRAIN, OR 97435-1117**

Thank you for selecting the Postal Service for your mailing needs. If you require additional assistance, please contact your local post office or Postal Service representative.

Sincerely,  
United States Postal Service

The customer reference number shown below is not validated or endorsed by the United States Postal Service. It is solely for customer use.

Customer Reference Number: C2311836.13154280



# United States Department of the Interior

BUREAU OF LAND MANAGEMENT  
Arizona State Office  
One North Central Avenue, Suite 800  
Phoenix, Arizona 85004-4427  
www.blm.gov/az/



OCT 14 2020

In Reply Refer To:  
3800 (9200) RM  
AMC439821

CERTIFIED MAIL - RETURN RECEIPT REQUESTED No. 9214 8901 9403 8322 5889 81

## DECISION

RICHARD CUMMINGS : This Decision Affects Those Claims  
1188 IDAHO AVE : Shown in the Block Below.  
COOS BAY, OR 97420-1100 :

---

AMC439821 - AMC439829  
MORNING STAR #1 - MORNING STAR #9

---

### MINING CLAIM(S) DECLARED FORFEIT

The mining claim(s) listed above has/have been declared forfeit for failure to timely file the required maintenance fee payment or small miner's maintenance fee waiver (waiver) on or before September 1, 2020.

Claimants are required to pay an annual non-refundable maintenance fee of \$165 per 20 acres or portion thereof, or submit a waiver, on or before September 1 of each year. There is no grace period and late filings cannot be accepted. These requirements were established by 30 U.S.C. 28f-1, as amended, and 43 Code of Federal Regulations (CFR) 3834 and 3835.

Our records show that we did receive a maintenance fee payment for the above listed mining claim(s); however your document was postmarked and/or received after September 1, 2020. Therefore, the claim(s) are forfeit. The maintenance fee that was received late will be refunded at the conclusion of the 30 days appeal period.

Effective October 1, 2018, Tax Identification Numbers (TINs) and Automatic Clearing House (ACH) information are required for refunds over \$200. Enclosed is SF 3381, ACH

Vendor/Miscellaneous Payment Enrollment Form, along with the instructions for completing the form. In order for us to process the refund, please complete the form and return it to this office.

### **Reclamation Requirements**

This decision does not relieve you of the liability for reclamation of all areas disturbed by your activities on lands covered by the subject mining claim(s) and/or site(s). After you complete the reclamation, you must notify the authorized officer of the appropriate surface managing agency so that the authorized officer may conduct a final site inspection and determine whether you may be released from liability. If you fail to reclaim the land to the satisfaction of the authorized officer, the surface management agency may cite you for noncompliance under its surface management regulations.

For land administered by the Bureau of Land Management (BLM), if you fail to reclaim the land to the satisfaction of the authorized officer as required in 43 CFR Subpart 3809, BLM will issue an order of noncompliance under 43 CFR 3809.601(a). If you fail to comply with the noncompliance order, BLM may take further action under 43 CFR 3809.604. Failure to conduct reclamation is a prohibited act that may subject you to criminal penalties. See 43 CFR 3809.605(h) and 43 CFR 3809.700.

### **Appeal Procedures**

This decision may be appealed to the Interior Board of Land Appeals, Office of the Secretary, in accordance with the regulations contained in 43 CFR, Part 4, and the enclosed Form 1842-1. If an appeal is taken, your notice of appeal must be filed in this office (at the above address) within 30 days from receipt of this decision. The appellant has the burden of showing that the decision appealed from is in error.

If you wish to file a petition pursuant to regulation 43 CFR 4.21 (58 FR 4939, January 19, 1993) for a stay of the effectiveness of this decision during the time that your appeal is being reviewed by the Board, the petition for a stay must accompany your notice of appeal. A petition for a stay is required to show sufficient justification based on the standards listed below. Copies of the notice of appeal and petition for a stay must also be submitted to each party named in this decision and to the Interior Board of Land Appeals and to the appropriate Office of the Solicitor (see 43 CFR 4.413) at the same time the original documents are filed with this office. If you request a stay, you have the burden of proof to demonstrate that a stay should be granted.

### **Standards for Obtaining a Stay**

Except as otherwise provided by law or other pertinent regulation, a petition for a stay of a decision pending appeal shall show sufficient justification based on the following standards:

- (1) The relative harm to the parties if the stay is granted or denied,
- (2) The likelihood of the appellant's success on the merits,
- (3) The likelihood of immediate and irreparable harm if the stay is not granted, and
- (4) Whether the public interest favors granting the stay.

Please include your AMC serial number(s) on all correspondence. If additional information is required, please call RéAnn Myers at 602-417-9413.

A handwritten signature in blue ink, appearing to read 'Amy F. DePestel', with a small 'Fov' written below it.

Amy F. DePestel  
Supervisory Land Law Examiner  
Lands, Minerals and Energy Division

Enclosure

Date Produced: 10/26/2020

ConnectSuite Inc.:

The following is the delivery information for Certified Mail™/RRE item number 9214 8901 9403 8322 5889 81. Our records indicate that this item was delivered on 10/20/2020 at 03:43 p.m. in COOS BAY, OR 97420. The scanned image of the recipient information is provided below.

Signature of Recipient :

Signature	X <i>W C - 6 C 19</i>
Printed Name	<i>R Cummings</i>

Address of Recipient :

Delivery Address	<i>1188 7 Lake</i>
------------------	--------------------


Thank you for selecting the Postal Service for your mailing needs. If you require additional assistance, please contact your local post office or Postal Service representative.

Sincerely,  
United States Postal Service

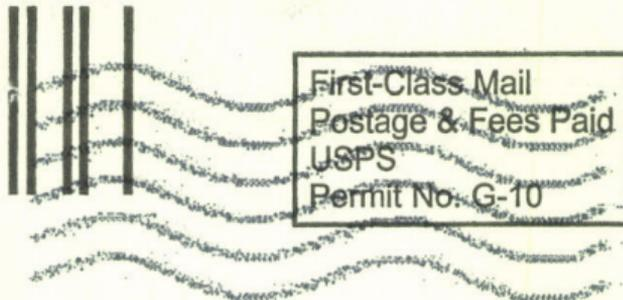
The customer reference number shown below is not validated or endorsed by the United States Postal Service. It is solely for customer use.

Customer Reference Number: C2311836.13154281

USPS TRACKING #



9590 9402 2684 6351 9082 77



First-Class Mail  
Postage & Fees Paid  
USPS  
Permit No. G-10

United States  
Postal Service

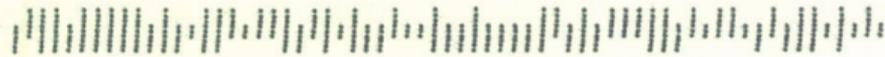
RECEIVED  
BLM AZ STATE OFFICE

2017 JUL 25 P 2:57

PHOENIX, ARIZONA

Sender: Please print your name, address, and ZIP+4® in this box®

UNITED STATES  
DEPARTMENT OF THE INTERIOR  
Bureau of Land Management  
Arizona State Office  
One N. Central Avenue, Suite 800  
Phoenix, AZ 85004-4427



**SENDER: COMPLETE THIS SECTION**

- Complete items 1, 2, and 3.
- Print your name and address on the reverse so that we can return the card to you.
- Attach this card to the back of the mailpiece, or on the front if space permits.

**1. Article Addressed to:**

KELLY WHITLOCK AND  
 RICHARD CUMMINGS  
 PO BOX 1117  
 DRAIN OR 97435-1117  
 4920/RM/AMC439821



9590 9402 2684 6351 9082 77

**2. Article Number (Transfer from service label)**

7014 2870 0000 1116 1933

**COMPLETE THIS SECTION ON DELIVERY****A. Signature**

X

*Kelly Whitlock*

Agent

Addressee

**B. Received by (Printed Name)**

KELLY WHITLOCK

**C. Date of Delivery**

7/20/17

**D. Is delivery address different from item 1?**

Yes

If YES, enter delivery address below:

No

**3. Service Type**

Adult Signature

Adult Signature Restricted Delivery

Certified Mail®

Certified Mail Restricted Delivery

Collect on Delivery

Collect on Delivery Restricted Delivery

Priority Mail Express®

Registered Mail™

Registered Mail Restricted Delivery

Return Receipt for Merchandise

Signature Confirmation™

Signature Confirmation Restricted Delivery

il Restricted Delivery



# United States Department of the Interior



BUREAU OF LAND MANAGEMENT  
Arizona State Office  
One North Central Avenue, Suite 800  
Phoenix, Arizona 85004-4427  
www.blm.gov/az/

JUL 14 2017

In Reply Refer To:  
3800 (9200) RM  
**AMC439821**

CERTIFIED MAIL - RETURN RECEIPT REQUESTED No. 7014 2870 0000 1116 1933

### NOTICE

KELLY WHITLOCK  
RICHARD CUMMINGS : This Notice Affects the Claims  
PO BOX 1117 : Shown in the Block Below.  
DRAIN, OR 97435-1117 :

---

AMC439821-AMC439829  
MORNING STAR #1 - MORNING STAR #9

---

### Mining Claim Location Notices – Address Corrections Required

Pursuant to Title 43 Code of Federal Regulations (CFR) 3832.1, this office received your notice(s) of location for recordation of mining claims. In accordance with 43 CFR 3832.11 the claim(s) listed above cannot be recorded as filed. They must be corrected to include the current mailing address for each additional claimant listed on the location notice(s).

You must provide the requested information for each claim listed above to correct the defect. Please do this by providing the appropriate address corrections. If the information is not received, the additional mining claimant(s) may not acquire the possessory right(s) to the claim(s).

If additional information is required, please contact RéAnn Myers at 602-417-9413. Please include your AMC serial number(s) on all correspondence.

Lucas Lucero  
Deputy State Director  
Lands, Minerals and Energy Division

**NOTICE!!**

**These documents have been scanned!**

**Do not place un-scanned documents beneath this notice!**

**Do not remove this notice from this file!**

GPO Jacket No. 560-102  
Print Order 61540  
Rise Business Services, LLC  
Job=AZ15 5/1/2019



Box Number= AZ15014



Claim Begin-End: AMC439821-AMC439829

3 Transfers



AZ15014-8

AMC439776-AMC440076

439821

**MAINTENANCE FEE PAYMENT**

Claimant Name: KELLY WHITLOCK  
 Address: P.O. Box 1117  
 City: DRAIN State: OR Zip: 97435  
 Telephone: (541) 836-2543  
 E-mail address: pegi@pacinfo.com  
 Signature: Kelly Whitlock 08/19/2018

Check here if this is a change of address.

RECEIVED  
 BLM AZ STATE OFFICE  
 2018 AUG 22 A 11:44  
 PHOENIX, ARIZONA  
 BLM  
 Date  
 Stamp

LINE NO.	AMC NUMBER	CLAIM/SITE NAME	COUNTY RECORDER DATA (If available)	TWP	RNG	SEC
1	439821	MORNING STAR #1		22N	13W	1
2	439822	MORNING STAR #2		22N	13W	1
3	439823	MORNING STAR #3		22N	13W	1
4	439824	MORNING STAR #4		22N	13W	1
5	439825	MORNING STAR #5		22N	13W	1
6	439826	MORNING STAR #6		22N	13W	1
7	439827	MORNING STAR #7		22N	13W	1
8	439828	MORNING STAR #8		22N	13W	1
9	439829	MORNING STAR #9		22N	13W	1
10						

List additional claims on Form MCF114.

**Bureau of Land Management**  
**Arizona State Office**  
[www.blm.gov/az/](http://www.blm.gov/az/)

No. of Claims\*: \_\_\_\_\_ x \$155 = \_\_\_\_\_  
 Check No: \_\_\_\_\_  
 Receipt No.: 4249926  
 For BLM Use Only

**INTERESTED**  
 AUG 28 2018  
 BY: RAM

\* \$155 per lode mining claim, mill site, or tunnel site; and \$155 for each 20 acres or portion thereof for each placer mining claim.

Form: MCF112  
 Revised July 2014

TUE - 21 AUG AA  
STANDARD OVERNIGHT


FedEx  
TRK# 8105 8065 1803  
0200

85004  
AZ-US  
PHX

WP ZSYA



FTD 794719 29AUG18 EUSA 546C1/3305/0C6A



fedex.com 1.800.GoFedEx 1.800.463.3339

FedEx Express Package US Airbill  
FedEx Tracking Number 8105 8065 1803

1 From  
Date 08/20/2018

Sender's Name KELLY WHITLOCK Phone 541 836-2543

Company

Address 500 ROCK CREEK RD.

City DRAIN State OR ZIP 97435

2 Your Internal Billing Reference

3 To Recipient's Name

Company U.S. DEPT. OF THE INTERIOR / BLM

Address ONE N. CENTRAL AVE. SUITE 800  
We cannot deliver to P.O. boxes or P.O. ZIP codes.

Address  
Use this line for the HOLD location address or for continuation of your shipping address.

City PHOENIX State AZ ZIP 85004



8105 8065 1803

RECEIVED  
BLM AZ STATE OFFICE  
AUG 22 A 11:44  
PHOENIX, ARIZONA

Align top of FedEx...  
Form ID No. 0200  
Recipient's Copy

4 Express Package Service \* To most locations. Packages up to 150 lbs. For packages over 150 lbs. use the FedEx Express Freight US Airbill.

Next Business Day  
 FedEx First Overnight  
 FedEx Priority Overnight  
 FedEx Standard Overnight  
2 or 3 Business Days  
 FedEx 2Day A.M.  
 FedEx 2Day  
 FedEx Express Saver

5 Packaging \* Declared value limit \$500.  
 FedEx Envelope\*  FedEx Pak\*  FedEx Box  FedEx Tube  Other

6 Special Handling and Delivery Signature Options Fees may apply. See the FedEx Service Guide.  
 Saturday Delivery  
 No Signature Required  
 Direct Signature  
 Indirect Signature

Does this shipment contain dangerous goods?  
 No  Yes  
Restrictions apply for dangerous goods — see the current FedEx Service Guide.  
 Cargo Aircraft Only

7 Payment Bill to:  
 Sender Acct. No. in Section 1 will be billed.  Recipient  Third Party  Credit Card  Cash/Check

Total Packages Total Weight  
Credit Card Auth.

Your liability is limited to US\$100 unless you declare... See the current FedEx Service Guide for details.  
Rev. Date 3/15 • Part #167002 • ©2012-2013 U.S.A. RRDA 00/00

RT 277  
ST 21.3  
D 6 15:00  
08/21

644

Align bottom of peel-and-stick airbill or pouch here.

**United States Department of the Interior**  
**Bureau of Land Management**  
 DIV OF LANDS, MINRLS & ENERGY  
 ONE N CENTRAL AVE  
 PHOENIX, AZ 85004 -4427  
 Phone: 602-417-9200

Receipt

No: 4243926

<b>Transaction #:</b> 4359373	
<b>Date of Transaction:</b> 08/24/2018	
CUSTOMER:	
KELLY S WHITLOCK PO BOX 1117 DRAIN,OR 97435-1117 US	

LINE #	QTY	DESCRIPTION	REMARKS	UNIT PRICE	TOTAL
1	1.00	LOCATABLE MINERALS / MINING CLAIMS-NOT NEW-UNADJUD,ONE AUTH NO. ONLY / MINING CLAIM MONEY RECEIVED CASES: AMC439821/\$1485.00	MAINT 2019/9 NOI 2018/9	- n/a -	1485.00
<b>TOTAL:</b>					<b>\$1,485.00</b>

PAYMENT INFORMATION			
1	AMOUNT:	1395.00	POSTMARKED: N/A
	TYPE:	CHECK	RECEIVED: 08/22/2018
	CHECK NO:	5490	
	NAME:	WHITLOCK, KELLY S PO BOX 1117 DRAIN OR 97435-1117 US	
2	AMOUNT:	90.00	POSTMARKED: N/A
	TYPE:	CHECK	RECEIVED: 08/22/2018
	CHECK NO:	5491	
	NAME:	WHITLOCK, KELLY S PO BOX 1117 DRAIN OR 97435-1117 US	

REMARKS

This receipt was generated by the automated BLM Collections and Billing System and is a paper representation of a portion of the official electronic record contained therein.

439821

**NOTICE OF INTENTION TO HOLD MINING CLAIMS/SITES**

When Recorded Return Document to:

KELLY WHITLOCK  
P. O. Box 1117  
DRAIN, OR 97435

RECEIVED  
BLM AZ STATE OFFICE  
2018 AUG 22 A 11:44  
PHOENIX, ARIZONA  
BLM  
Date  
Stamp

Check here if this is a change of address.  
Telephone: (541) 836-2543  
E-mail Address: degi@pacinfo.com

I (We) intend to hold the claims(s) and/or site(s) listed below for the calendar year 2018, and I (We) have filed or will file a Notice of Intent to Hold in the county where the claim (s) is located.

Reason for filing a Notice of Intent to Hold instead of an assessment work filing (check one):

- Maintenance fee was paid to maintain claim(s) during this assessment year.
- Mill or tunnel sites.
- Claim(s) was located during the current assessment year.
- BLM has deferred assessment work (attach copy of decision granting deferment, or pending petition for deferment including date petition was filed.)

Line No.	AMC NUMBER	CLAIM/SITE NAME	COUNTY RECORDER DATA (If available)	TWP	RNG	SEC
1	439821	MORNING STAR #1		22 N	13 W	1
2	439822	MORNING STAR #2		22 N	13 W	1
3	439823	MORNING STAR #3		22 N	13 W	1
4	439824	MORNING STAR #4		22 N	13 W	1
5	439825	MORNING STAR #5		22 N	13 W	1
6	439826	MORNING STAR #6		22 N	13 W	1
7	439827	MORNING STAR #7		22 N	13 W	1
8	439828	MORNING STAR #8		22 N	13 W	1
9	439829	MORNING STAR #9		22 N	13 W	1
10						

ENTERED  
AUG 28 2018  
BY: RAM

NOTICE OF INTENTION TO HOLD MINING CLAIMS/SITES  
page 2

RECEIVED BLM AZ STATE OFFICE 2010 AUG 22 A 11:44 PHOENIX, ARIZONA	BLM Date Stamp
--	----------------------

1. State of Arizona, County of MOHAVE

2. I (Name) KELLY WHITLOCK

3. Reside at (Address) 500 ROCK CREEK RD.

City DRAIN County DOUGLAS State OR Zip 97435 being duly sworn, depose and say that I am a citizen of the United States, more than eighteen years of age, that all of the facts set forth in this notice, subject to the provisions and penalties of 18 U.S.C. 1001 pertaining to the filing of false, fictitious, or fraudulent statements with the United States, are true and correct according to the best of my knowledge, information and belief.

4. Owner's name and address (if not shown in Items 1-3 above), \_\_\_\_\_

5. Dated: 08/19/2018 Signature: *Kelly Whitlock*

Bureau of Land Management  
Arizona State Office  
[www.blm.gov/az](http://www.blm.gov/az)

No. of Claims: _____ x \$10 = _____
Check No: _____ Init. _____
Receipt No.: <u>1243906</u>
For BLM Use Only

**United States Department of the Interior**  
**Bureau of Land Management**  
 DIV OF LANDS, MINRLS & ENERGY  
 ONE N CENTRAL AVE  
 PHOENIX, AZ 85004 -4427  
 Phone: 602-417-9200

Receipt

No: 4243926

<b>Transaction #:</b> 4359373	
<b>Date of Transaction:</b> 08/24/2018	
CUSTOMER:	
KELLY S WHITLOCK PO BOX 1117 DRAIN,OR 97435-1117 US	

LINE #	QTY	DESCRIPTION	REMARKS	UNIT PRICE	TOTAL
1	1.00	LOCATABLE MINERALS / MINING CLAIMS-NOT NEW-UNADJUD,ONE AUTH NO. ONLY / MINING CLAIM MONEY RECEIVED CASES: AMC439821/\$1485.00	MAINT 2019/9 NOI 2018/9	- n/a -	1485.00
<b>TOTAL:</b>					<b>\$1,485.00</b>

PAYMENT INFORMATION			
1	AMOUNT:	1395.00	POSTMARKED: N/A
	TYPE:	CHECK	RECEIVED: 08/22/2018
	CHECK NO:	5490	
	NAME:	WHITLOCK, KELLY S PO BOX 1117 DRAIN OR 97435-1117 US	
2	AMOUNT:	90.00	POSTMARKED: N/A
	TYPE:	CHECK	RECEIVED: 08/22/2018
	CHECK NO:	5491	
	NAME:	WHITLOCK, KELLY S PO BOX 1117 DRAIN OR 97435-1117 US	

REMARKS

This receipt was generated by the automated BLM Collections and Billing System and is a paper representation of a portion of the official electronic record contained therein.

AMC 439821

**MAINTENANCE FEE PAYMENT**

Claimant Name: KELLY WHITLOCK  
Address: P.O. Box 1117  
City: DRAIN State: OR Zip: 97435  
Telephone: (541) 836-2543  
E-mail address: pegi@pacinfo.com  
Signature: Kelly Whitlock 08/29/2017

BLM Date Stamp  
RECEIVED  
BLM PHOENIX OFFICE  
PHOENIX, ARIZONA  
2017 AUG 30 P 1:20

Check here if this is a change of address.

LINE NO.	AMC NUMBER	CLAIM/SITE NAME	COUNTY RECORDER DATA (If available)	TWP	RNG	SEC
1	439821	MORNING STAR #1		22N	13W	1
2	439822	MORNING STAR #2		22N	13W	1
3	439823	MORNING STAR #3		22N	13W	1
4	439824	MORNING STAR #4		22N	13W	1
5	439825	MORNING STAR #5		22N	13W	1
6	439826	MORNING STAR #6		22N	13W	1
7	439827	MORNING STAR #7		22N	13W	1
8	439828	MORNING STAR #8		22N	13W	1
9	439829	MORNING STAR #9		22N	13W	1
10						

List additional claims on Form MCF114.

**Bureau of Land Management**  
**Arizona State Office**  
[www.blm.gov/az/](http://www.blm.gov/az/)

No. of Claims\*: 9 x \$155 = 1,395  
Check No: 5374 Init. MLC  
Receipt No.: 59167315  
For BLM Use Only

\* \$155 per lode mining claim, mill site, or tunnel site; and \$155 for each 20 acres or portion thereof for each placer mining claim.

Form: MCF112  
Revised July 2014

This form is available from the Arizona Geological Survey and may be reproduced.

ENTERED  
SEP 06 2017  
BY: [Signature]

4077248

**NOTICE OF INTENTION TO HOLD MINING CLAIMS/SITES**

When Recorded Return Document to:

KELLY WHITLOCK

P.O. Box 1117

DRAIN, CR 97435

Check here if this is a change of address.

Telephone: (541) 836-2543

E-mail Address: pegi@pacinfo.com

BLM  
Date  
Stamp

RECEIVED  
BLM / PHOENIX OFFICE  
2017 AUG 30 P 1:29  
PHOENIX, ARIZONA

I (We) intend to hold the claims(s) and/or site(s) listed below for the calendar year 2017, and I (We) have filed or will file a Notice of Intent to Hold in the county where the claim (s) is located.


Reason for filing a Notice of Intent to Hold instead of an assessment work filing (check one):

- Maintenance fee was paid to maintain claim(s) during this assessment year.
- Mill or tunnel sites.
- Claim(s) was located during the current assessment year.
- BLM has deferred assessment work (attach copy of decision granting deferment, or pending petition for deferment including date petition was filed.)

Line No.	AMC NUMBER	CLAIM/SITE NAME	COUNTY RECORDER DATA (If available)	TWP	RNG	SEC
1	439821	MORNING STAR #1		22 N	13 W	1
2	439822	MORNING STAR #2		22 N	13 W	1
3	439823	MORNING STAR #3		22 N	13 W	1
4	439824	MORNING STAR #4		22 N	13 W	1
5	439825	MORNING STAR #5		22 N	13 W	1
6	439826	MORNING STAR #6		22 N	13 W	1
7	439827	MORNING STAR #7		22 N	13 W	1
8	439828	MORNING STAR #8		22 N	13 W	1
9	439829	MORNING STAR #9		22 N	13 W	1
10						

481  


NOTICE OF INTENTION TO HOLD MINING CLAIMS/SITES  
page 2



1. State of Arizona, County of MOHAVE

2. I (Name) KELLY WHITLOCK

3. Reside at (Address) 500 ROCK CREEK RD.

City DRAIN County DOUGLAS State OR Zip 97435 being duly sworn, depose and say that I am a citizen of the United States, more than eighteen years of age, that all of the facts set forth in this notice, subject to the provisions and penalties of 18 U.S.C. 1001 pertaining to the filing of false, fictitious, or fraudulent statements with the United States, are true and correct according to the best of my knowledge, information and belief.

4. Owner's name and address (If not shown in Items 1-3 above). \_\_\_\_\_

5. Dated: 08/29/2017 Signature: Kelly Whitlock

Bureau of Land Management  
Arizona State Office  
[www.blm.gov/az](http://www.blm.gov/az)

No. of Claims:	<u>9</u>	x \$10 =	<u>90</u>
Check No:	<u>5375</u>	Init.	<u>[Signature]</u>
Receipt No.:	<u>2161315</u>		
<b>For BLM Use Only</b>			

**United States Department of the Interior  
Bureau of Land Management  
DIV OF LANDS, MINRLS & ENERGY  
ONE N CENTRAL AVE  
PHOENIX, AZ 85004 -4427  
Phone: 602-417-9200**

Receipt

No: 3967375

<b>Transaction #:</b> 4077248	
<b>Date of Transaction:</b> 08/31/2017	
CUSTOMER:	
KELLY S WHITLOCK PO BOX 1117 DRAIN, OR 97435-1117 US	

LINE #	QTY	DESCRIPTION	REMARKS	UNIT PRICE	TOTAL
1	1.00	LOCATABLE MINERALS / MINING CLAIMS- NOT NEW-UNADJUD, ONE AUTH NO. ONLY / MINING CLAIM MONEY RECEIVED CASES: AMC439821/\$1395.00	MAINT 2018/9	- n/a -	1395.00
2	1.00	LOCATABLE MINERALS / MINING CLAIMS- NOT NEW-UNADJUD, ONE AUTH NO. ONLY / MINING CLAIM MONEY RECEIVED CASES: AMC439821/\$90.00	NOI 2017/9	- n/a -	90.00
<b>TOTAL:</b>					<b>\$1,485.00</b>

PAYMENT INFORMATION					
1	AMOUNT:	1395.00	POSTMARKED:	08/29/2017	
	TYPE:	CHECK	RECEIVED:	08/30/2017	
	CHECK NO:	5374			
	NAME:	WHITLOCK, KELLY S PO BOX 1117 DRAIN OR 97435-1117 US			
2	AMOUNT:	90.00	POSTMARKED:	08/29/2017	
	TYPE:	CHECK	RECEIVED:	08/30/2017	
	CHECK NO:	5375			
	NAME:	WHITLOCK, KELLY S PO BOX 1117 DRAIN OR 97435-1117 US			

REMARKS

**NOTICE!!**

**These documents have been scanned!**

**Do not place un-scanned documents beneath this notice!**

**Do not remove this notice from this file!**

GPO Jacket No. 560-102  
Print Order 61540  
Rise Business Services, LLC  
Job=AZ15 5/1/2019



Box Number= AZ15014



Claim Begin-End: AMC439821-AMC439829

4 Annual Filings



AZ15014-8

AMC439776-AMC440076

**MAINTENANCE FEE PAYMENT**

Claimant Name: Kelly Whitlock  
 Address: P. O. Box 1117  
 City: Drain State: OR Zip: 97435  
 Telephone: (541) 836-2543 / (541) 517-1883  
 E-mail address: pegi@pacinfo.com  
 Signature: *Kelly Whitlock*  
 Check here if this is a change of address.

RECEIVED  
 BLM AZ STATE OFFICE  
 2020 SEP -4 A 11:40  
 PHOENIX, ARIZONA  
 BLM  
 Date  
 Stamp

LINE NO.	AMC NUMBER	CLAIM/SITE NAME	COUNTY RECORDER DATA (If available)	TWP	RNG	SEC
1	439821	Morning Star #1		22 N	13 W	1
2	439822	Morning Star #2		22 N	13 W	1
3	439823	Morning Star #3		22 N	13 W	1
4	439824	Morning Star #4		22 N	13 W	1
5	439825	Morning Star #5		22 N	13 W	1
6	439826	Morning Star #6		22 N	13 W	1
7	439827	Morning Star #7		22 N	13 W	1
8	439828	Morning Star #8		22 N	13 W	1
9	439829	Morning Star #9		22 N	13 W	1
10						

List additional claims on Form MCF114.

**Bureau of Land Management  
 Arizona State Office**

<https://www.blm.gov/arizona>

No. of Claims\*: 9 x <sup>165</sup> \$155 = 1485<sup>00</sup>  
 Check No: 5736 Init. PER  
 Receipt No.: 4800770  
**For BLM Use Only**

\* \$155 per lode mining claim, mill site, or tunnel site; and \$155 for each 20 acres or portion thereof for each placer mining claim.

**Form: MCF112**  
 Revised Oct 2018

This form is available from the **Arizona Geological Survey** and may be reproduced.

*UNTIMELY FILED  
 POSTMARKED 9/3/2020*

**United States Department of the Interior  
Bureau of Land Management**

DIV OF LANDS, MINRLS & ENERGY  
ONE N CENTRAL AVE  
PHOENIX, AZ 85004 -4427  
Phone: 602-417-9200

Receipt

No: 4800770

<b>Transaction #:</b> 4928063	
<b>Date of Transaction:</b> 09/09/2020	
CUSTOMER:	
KELLY S WHITLOCK PO BOX 1117 DRAIN,OR 97435-1117 US	

LINE #	QTY	DESCRIPTION	REMARKS	UNIT PRICE	TOTAL
1	1.00	LOCATABLE MINERALS / MINING CLAIMS-NOT NEW-UNADJUD,ONE AUTH NO. ONLY / MINING CLAIM MONEY RECEIVED CASES: AMC439821/\$1395.00	2021 MAINT/9	- n/a -	1395.00
<b>TOTAL:</b>					<b>\$1,395.00</b>

*RECEIVED  
PROCESSED  
11/25/20*

PAYMENT INFORMATION					
1	AMOUNT:	1395.00	POSTMARKED:	N/A	
	TYPE:	CHECK	RECEIVED:	09/09/2020	
	CHECK NO:	5736			
	NAME:	WHITLOCK, KELLY S PO BOX 1117 DRAIN OR 97435-1117 US			

REMARKS
PAYMENT IS SHORT \$90

This receipt was generated by the automated BLM Collections and Billing System and is a paper representation of a portion of the official electronic record contained therein.

RECEIVED  
BLM AZ STATE OFFICE  
2020 SEP - 4 AM 11:30  
PHOENIX, ARIZONA

# FedEx

06562054

fedex.com 1.800.GoFedEx 1.800.463.3339

1349

RECEIVED  
BLM AZ STATE OFFICE  
2020 SEP - 4 AM 11:40  
PHOENIX, ARIZONA  
C  
0009  
09.03  
10:30  
1

Date 9/10/2020

Sender's Name Kelly Whitaker Phone 541 571-1935

Company

Address 500 Race Creek Rd Dept./Floor/Suite/Room

City DRAIL State OR ZIP 97435

2 Your Internal Billing Reference

3 To Recipients Name Phone

Company U.S. DEPT OF THE INTERIOR / BLM

Address ONE N CENTRAL AVE SUITE 800 Dept./Floor/Suite/Room

We cannot deliver to P.O. boxes or P.O. ZIP codes.

Address PHOENIX State AZ ZIP 85004

Use this line for the HOLD location address or for combination of your shipping address.

Hold Weekday  
FedEx location address required. NOT available for FedEx First Overnight.

Hold Saturday  
FedEx location address required. Available ONLY for FedEx 2Day to select locations.

8117 3703 0009

Next Business Day

FedEx First Overnight  
Earliest next business morning delivery to select locations. Friday shipments will be delivered on Monday unless Saturday Delivery is selected.

FedEx Priority Overnight  
Next business morning\* FedEx shipments will be delivered on Monday unless Saturday Delivery is selected.

FedEx Standard Overnight  
Next business morning\* FedEx shipments will be delivered on Monday unless Saturday Delivery is selected.

2 or 3 Business Days

FedEx 2Day AM  
Second business morning\* Saturday Delivery NOT available.

FedEx 2Day  
Second business morning\* Thursday shipments will be delivered on Monday unless Saturday Delivery is selected.

FedEx Express Saver  
Third business day\* Saturday Delivery NOT available.

5 Packaging \*Declared value limit \$500.

FedEx Envelope\*  FedEx Pak\*  FedEx Box  FedEx Tube  Other

6 Special Handling and Delivery Signature Options Fees may apply. See the FedEx Service Guide.

Saturday Delivery  
NOT available for FedEx Standard Overnight, FedEx 2Day/AM, or FedEx Express Saver.

No Signature Required  
Package must be uncracked and containing a signature for delivery.

Direct Signature  
Someone at recipient's address may sign for delivery.

Indirect Signature  
This one is available at recipient's address may sign for delivery\* for residential deliveries only.

Does this shipment contain dangerous goods?  
One box must be checked.

No  Yes  
Asper attached Shipper's Declaration. Shipper's Declaration not required.

Shipper's Declaration  
Someone at recipient's address may sign for delivery.

Dry Ice  
Dry Ice 9.00 186 X No

Cargo Aircraft Only

7 Payment Bill to:

Sender  Acct. No. in Station  Recipient  Third Party  Credit Card  Cash/Check

Total Packages Total Weight lbs.


Credit Card Info

Obtain receipt Acct. No.

Your liability is limited to US\$100 unless you declare a higher value. See the current FedEx Service Guide for details.  
Rev. Date 3/15 • Print #187001 • ©2012-2015 FedEx • PRINTED IN U.S.A. SIMM

644

FedEx  
TRK# 8117 3703 0009  
WP ZSYA  
85004  
AZ-US  
PHX  
THU - 03 SEP 10:30A  
PRIORITY OVERNIGHT



FTD 3092111 02SFP20 CUGA 56RCS/1545/0562

RECEIVED  
ELM AZ STATE OFFICE  
2020 SEP - 4 AM 11:30  
PHOENIX, ARIZONA



06562054 fedex.com 1.800.GoFedEx 1.800.463.3339 13492



Package  
US Airbill

Tracking Number  
8117 3703 0009

1 From  
Date 09/02/2020  
Sender's Name Kelly Whitlock  
Company  
Address 500 Race Creek Rd  
City Drain State OR ZIP 97425  
Dept./Floor/Suite/Room

Phone 541 517 1883

2 Your Internal Billing Reference

3 To  
Recipient's Name  
Company  
Address  
City Drain State OR ZIP 97425  
Dept./Floor/Suite/Room

Address  
We cannot deliver to PO boxes or PO ZIP codes.  
Address  
City Phoenix State AZ ZIP 85004



8117 3703 0009

Form ID No. 0200

4 Express Package Service \*To most locations.

Next Business Day

FedEx First Overnight  
Locations: Friday shipments will be delivered on Monday unless Saturday Delivery is selected.

FedEx Priority Overnight  
Shipments will be delivered on Monday unless Saturday Delivery is selected.

FedEx Standard Overnight  
Saturday Delivery NOT available.

2 or 3 Business Days

FedEx 2-Day A.M.  
Second business morning.  
Saturday 9:00 AM available.

FedEx 2-Day  
Shipments will be delivered on Monday unless Saturday Delivery is selected.

FedEx Express Saver  
Saturday Delivery NOT available.

5 Packaging \*Declared value limit \$500.  
FedEx Envelope\* FedEx Pak\* FedEx Box FedEx Tube FedEx OR

6 Special Handling and Delivery Signature Options Fees may apply. See the FedEx Service Guide.  
Saturday Delivery  
Not available for FedEx Standard Overnight, FedEx 2Day A.M., or FedEx Express Saver.

No Signature Required  
Package may be left without obtaining a signature for delivery.  
Direct Signature  
Someone at recipient's address may sign for delivery.  
Indirect Signature  
If no one is available at recipient's address any sign for delivery for residential deliveries only.

Does this shipment contain dangerous goods?  
One box must be checked.  
No Yes  
As per attached Shipper's Declaration not required. Shipper's Declaration not required. Dry Ice Dry Ice 100 Cargo Aircraft Only

7 Payment Bill to:  
Sender Recipient Third Party Credit Card  
Enter FedEx Acct. No. or Credit Card No. below.  
Credit Card Acct. No. Card/Chk

\*Our liability is limited to US\$100 unless you declare a higher value. See the current FedEx Service Guide for details.  
Rev. Data 3/15 • Part #107001 • ©2012-2015 FedEx • PRINTED IN U.S.A. SIM



06:01  
06:01  
VNOZMVA\* XIN30HD  
117

FedEx  
TRK# 0200 8117 3703 0009  
WP ZSYA  
THU - 03 SEP 10:30A  
PRIORITY OVERNIGHT  
850004  
AZ-US  
PHX

Amc 439821

**MAINTENANCE FEE PAYMENT**

Claimant Name: KELLY WHITLOCK  
 Address: P.O. Box 1117  
 City: DRAIN State: OR Zip: 97435  
 Telephone: (541) 836-2543  
 E-mail address: pegi@pacinfo.com  
 Signature: Kelly Whitlock 08/22/2019  
 Check here if this is a change of address.

RECEIVED  
 BLM AZ STATE OFFICE  
 2019 AUG 23 P 2:08  
 PHOENIX, ARIZONA  
 BLM  
 Date  
 Stamp

LINE NO.	AMC NUMBER	CLAIM/SITE NAME	COUNTY RECORDER DATA (If available)	TWP	RNG	SEC
1	439821	MORNING STAR #1		22N	13W	1
2	439822	MORNING STAR #2		22N	13W	1
3	439823	MORNING STAR #3		22N	13W	1
4	439824	MORNING STAR #4		22N	13W	1
5	439825	MORNING STAR #5		22N	13W	1
6	439826	MORNING STAR #6		22N	13W	1
7	439827	MORNING STAR #7		22N	13W	1
8	439828	MORNING STAR #8		22N	13W	1
9	439829	MORNING STAR #9		22N	13W	1
10						

List additional claims on Form MCF114.

**Bureau of Land Management**  
**Arizona State Office**  
[www.blm.gov/az/](http://www.blm.gov/az/)

No. of Claims\*: \_\_\_\_\_ x \$155 = \_\_\_\_\_  
 Check No: \_\_\_\_\_ Init \_\_\_\_\_  
 Receipt No.: 4541891  
 For BLM Use Only

\* \$155 per lode mining claim, mill site, or tunnel site; and \$155 for each 20 acres or portion thereof for each placer mining claim.

Form: MCF112  
 Revised July 2014

ENTERED  
 AUG 27 2019  
 BY: [Signature]  
 Maintenance Fees

This form is available from the **Arizona Geological Survey** and may be reproduced.

**NOTICE OF INTENTION TO HOLD MINING CLAIMS/SITES**

When Recorded Return Document to:

KELLY WHITLOCK  
P.O. Box 1117  
DRAIN, OR 97435

Check here if this is a change of address.

Telephone: (541) 836-2543

E-mail Address: pegi@pacinfo.com

RECEIVED  
 BLM AZ STATE OFFICE  
 2019 AUG 23 P 2:08  
 PHOENIX, ARIZONA  
 BLM  
 Date  
 Stamp

I (We) intend to hold the claims(s) and/or site(s) listed below for the calendar year 2019, and I (We) have filed or will file a Notice of Intent to Hold in the county where the claim (s) is located.

Reason for filing a Notice of Intent to Hold instead of an assessment work filing (check one):

- Maintenance fee was paid to maintain claim(s) during this assessment year.
- Mill or tunnel sites.
- Claim(s) was located during the current assessment year.
- BLM has deferred assessment work (attach copy of decision granting deferment, or pending petition for deferment including date petition was filed.)

Line No.	AMC NUMBER	CLAIM/SITE NAME	COUNTY RECORDER DATA (If available)	TWP	RNG	SEC
1	439821	MORNING STAR #1		22N	13W	1
2	439822	MORNING STAR #2		22N	13W	1
3	439823	MORNING STAR #3		22N	13W	1
4	439824	MORNING STAR #4		22N	13W	1
5	439825	MORNING STAR #5		22N	13W	1
6	439826	MORNING STAR #6		22N	13W	1
7	439827	MORNING STAR #7		22N	13W	1
8	439828	MORNING STAR #8		22N	13W	1
9	439829	MORNING STAR #9		22N	13W	1
10						

# 4541891

NOTICE OF INTENTION TO HOLD MINING CLAIMS/SITES  
page 2

RECEIVED  
BLM AZ STATE OFFICE  
2019 AUG 23 P 2:08  
PHOENIX, ARIZONA  
BLM  
Date  
Stamp

- 1. State of Arizona, County of MOHAVE
- 2. I (Name) KELLY WHITLOCK
- 3. Reside at (Address) 500 ROCK CREEK RD.

City DRAIN County DOUGLAS State OR Zip 97435 being duly sworn, depose and say that I am a citizen of the United States, more than eighteen years of age, that all of the facts set forth in this notice, subject to the provisions and penalties of 18 U.S.C. 1001 pertaining to the filing of false, fictitious, or fraudulent statements with the United States, are true and correct according to the best of my knowledge, information and belief.

4. Owner's name and address (If not shown in Items 1-3 above). \_\_\_\_\_

5. Dated: 08/22/2019 Signature: *Kelly Whitlock*

Bureau of Land Management  
Arizona State Office  
[www.blm.gov/az](http://www.blm.gov/az)

No. of Claims: _____ x \$10 = _____
Check No: _____ Init. _____
Receipt No.: _____
<b>For BLM Use Only</b>

**United States Department of the Interior**  
**Bureau of Land Management**  
 DIV OF LANDS, MINRLS & ENERGY  
 ONE N CENTRAL AVE  
 PHOENIX, AZ 85004 -4427  
 Phone: 602-417-9200

Receipt	
No:	4541891

<b>Transaction #:</b> 4662851
<b>Date of Transaction:</b> 08/25/2019
<b>CUSTOMER:</b>
KELLY S WHITLOCK PO BOX 1117 DRAIN,OR 97435-1117 US

LINE #	QTY	DESCRIPTION	REMARKS	UNIT PRICE	TOTAL
1	1.00	LOCATABLE MINERALS / MINING CLAIMS-NOT NEW-UNADJUD,ONE AUTH NO. ONLY / MINING CLAIM MONEY RECEIVED <b>CASES: AMC439821/\$1575.00</b>	MAINT 2020/9 NOI 2019/9	- n/a -	1575.00
<b>TOTAL:</b>					<b>\$1,575.00</b>

PAYMENT INFORMATION			
1	AMOUNT:	90.00	POSTMARKED: N/A
	TYPE:	CHECK	RECEIVED: 08/23/2019
	CHECK NO:	5607	
	NAME:	WHITLOCK, KELLY S PO BOX 1117 DRAIN OR 97435-1117 US	
2	AMOUNT:	1485.00	POSTMARKED: N/A
	TYPE:	CHECK	RECEIVED: 08/23/2019
	CHECK NO:	5608	
	NAME:	WHITLOCK, KELLY S PO BOX 1117 DRAIN OR 97435-1117 US	

REMARKS

This receipt was generated by the automated BLM Collections and Billing System and is a paper representation of a portion of the official electronic record contained therein.

439821

**NOTICE OF INTENTION TO HOLD MINING CLAIMS/SITES**

When Recorded Return Document to:

KELLY WHITLOCK  
P.O. Box 1117  
DRAIN, OR 97435

RECEIVED  
 BLM AZ STATE OFFICE  
 2019 AUG 23 P 2:08  
 PHOENIX, ARIZONA  
 BLM  
 Date  
 Stamp

Check here if this is a change of address.  
 Telephone: (541) 836-2543

E-mail Address: pegi@pacinfo.com

I (We) intend to hold the claims(s) and/or site(s) listed below for the calendar year 2019, and I (We) have filed or will file a Notice of Intent to Hold in the county where the claim (s) is located.

Reason for filing a Notice of Intent to Hold instead of an assessment work filing (check one):

- Maintenance fee was paid to maintain claim(s) during this assessment year.
- Mill or tunnel sites.
- Claim(s) was located during the current assessment year.
- BLM has deferred assessment work (attach copy of decision granting deferment, or pending petition for deferment including date petition was filed.)

RECEIVED  
 BLM AZ STATE OFFICE  
 2019 SEP 1 P 12:44  
 PHOENIX, ARIZONA

Line No.	AMC NUMBER	CLAIM/SITE NAME	COUNTY RECORDER DATA (If available)	TWP	RNG	SEC
1	✓ 439821	MORNING STAR #1		22 N	13 W	1
2	✓ 439822	MORNING STAR #2		22 N	13 W	1
3	✓ 439823	MORNING STAR #3		22 N	13 W	1
4	✓ 439824	MORNING STAR #4		22 N	13 W	1
5	✓ 439825	MORNING STAR #5		22 N	13 W	1
6	✓ 439826	MORNING STAR #6		22 N	13 W	1
7	439827	MORNING STAR #7		22 N	13 W	1
8	439828	MORNING STAR #8		22 N	13 W	1
9	439829	MORNING STAR #9		22 N	13 W	1
10						

RECEIVED  
 SEP 2 2019  
 BY: [Signature]

# 4563179 / # 4541891  
 used to pay lines 7-9  
 used to pay lines 1-6

## Kelly Whitlock

---

**From:** Lininger, Michael <mlininger@blm.gov>  
**Sent:** Tuesday, August 27, 2019 12:25 PM  
**To:** pegi@pacinfo.com  
**Subject:** Maintenance Fee and NOI payment

Good afternoon Kelly Whitlock,

You recently submitted Maintenance Fee and NOI payments to the Bureau of Land Management Arizona State Office in Phoenix. The cost for maintenance fees per claim is \$165.00 / year and the cost for the NOI per claim is \$15.00 / year.

For 9 claims, the total amount due for these filings is \$1,620.00. Your payment was for \$1,575.00. I have applied \$1,485.00 of your payment to the maintenance fees for these claims. In order to complete processing of the NOI, you will need to send an additional \$45.00 to the BLM State Office here in Phoenix.

When you send the additional fees, please indicate that the payment is for additional NOI fees and provide the AMC numbers for each claim.

Please let me know if you have any questions or concerns.

Regards,

Mike Lininger  
Land Law Examiner  
Arizona State Office | Bureau of Land Management  
One North Central Ave.  
Suite 800  
Phoenix, AZ 85004  
(602) 417-9397

RECEIVED  
BLM AZ STATE OFFICE  
2019 SEP 17 P 12:44  
PHOENIX, ARIZONA

**United States Department of the Interior**  
**Bureau of Land Management**  
 DIV OF LANDS, MINRLS & ENERGY  
 ONE N CENTRAL AVE  
 PHOENIX, AZ 85004 -4427  
 Phone: 602-417-9200

Receipt	
No:	4563179

<b>Transaction #:</b> 4684521
<b>Date of Transaction:</b> 09/17/2019
<b>CUSTOMER:</b>
KELLY S WHITLOCK PO BOX 1117 DRAIN,OR 97435-1117 US

LINE #	QTY	DESCRIPTION	REMARKS	UNIT PRICE	TOTAL
1	1.00	LOCATABLE MINERALS / MINING CLAIMS-NOT NEW-UNADJUD,ONE AUTH NO. ONLY / MINING CLAIM MONEY RECEIVED CASES: AMC439821/\$45.00	ADDITIONAL FEES	- n/a -	45.00
<b>TOTAL:</b>					<b>\$45.00</b>

PAYMENT INFORMATION			
1	AMOUNT:	45.00	POSTMARKED: N/A
	TYPE:	CHECK	RECEIVED: 09/17/2019
	CHECK NO:	5610	
	NAME:	WHITLOCK, KELLY S PO BOX 1117 DRAIN OR 97435-1117 US	

REMARKS

This receipt was generated by the automated BLM Collections and Billing System and is a paper representation of a portion of the official electronic record contained therein.



AMC 439821  
Myers, Reann <rmyers@blm.gov>

---

**FW: copy of notice dated July 14, 2017 (AMC439821)**

1 message

---

**Kelly Whitlock** <KellyW@pacificenvironmentalgroup.com>  
Reply-To: KellyW@pacificenvironmentalgroup.com  
To: Reann Myers <rmyers@blm.gov>

Fri, Aug 11, 2017 at 8:25 AM

ReAnn

I believe that you are requesting the address for Richard Cummings so I am providing it here

If this is the wrong format, or I need to send it by mail or if I need to refile any forms with your agency or Mohave County please let me know and I will do what is required immediately

Richard Cummings  
1188 Idaho Street  
Coos Bay, Oregon 97420  
(541) 297-6102

Thank you in advance for helping us resolve this issue

Respectfully Submitted,

Kelly Whitlock  
500 Rock Creek Road  
P. O. Box 1117  
Drain, Oregon 97435  
(541) 836-2543 H.  
(541) 517-1883 C.

**From:** Brown, Pauline [mailto:paulinebrown@blm.gov]  
**Sent:** Thursday, August 10, 2017 2:59 PM  
**To:** pegi@pacinfo.com  
**Cc:** Reann Myers <rmyers@blm.gov>  
**Subject:** Fwd: copy of notice dated July 14, 2017 (AMC439821)



Mr. Whitlock,

I was able to locate the Notice dated July 14, 2017; per your request, I scanned a copy to replace the one you lost. You can provide the information to ReAnn via email if that is more convenient.

**NOTICE!!**

**These documents have been scanned!**

**Do not place un-scanned documents beneath this notice!**

**Do not remove this notice from this file!**

GPO Jacket No. 560-102  
Print Order 61540  
Rise Business Services, LLC  
Job=AZ15 5/1/2019



Box Number= AZ15014



Claim Begin-End: AMC439821-AMC439829

5 Miscellaneous



AZ15014-8

AMC439776-AMC440076

11/25/2020

Reversal Confirmation

*AMC 439821*

**Authorized Date** 11/25/2020

**Instructions to Accounts** AZ BLM REFUND \$1395, TO KELLY S WHITLOCK; FOR LATE 2021  
MAINTENANCE FEES, ON AMC439821 - AMC439829, RECEIPT #4800770. RM

**Login ID** 6222

**Entry Date** 11/25/2020

**Total Amount** \$1,395.00

**MAINTENANCE FEE PAYMENT**

Claimant Name: Kelly Whitlock  
 Address: P. O. Box 1117  
 City: Drain State: OR Zip: 97435  
 Telephone: (541) 836-2543 / (541) 517-1883  
 E-mail address: pegi@pacinfo.com  
 Signature: *Kelly Whitlock*  
 Check here if this is a change of address.

BLM  
Date  
Stamp

RECEIVED  
BLM AZ STATE OFFICE  
2020 SEP - 4 A 11:40  
PHOENIX, ARIZONA

LINE NO.	AMC NUMBER	CLAIM/SITE NAME	COUNTY RECORDER DATA (If available)	TWP	RNG	SEC
1	439821	Morning Star #1		22 N	13 W	1
2	439822	Morning Star #2		22 N	13 W	1
3	439823	Morning Star #3		22 N	13 W	1
4	439824	Morning Star #4		22 N	13 W	1
5	439825	Morning Star #5		22 N	13 W	1
6	439826	Morning Star #6		22 N	13 W	1
7	439827	Morning Star #7		22 N	13 W	1
8	439828	Morning Star #8		22 N	13 W	1
9	439829	Morning Star #9		22 N	13 W	1
10						

List additional claims on Form MCF114.

**Bureau of Land Management  
Arizona State Office**

<https://www.blm.gov/arizona>

No. of Claims\*: 9 x \$<sup>165</sup>155 = 1485<sup>00</sup>  
 Check No: 5736 Init. PER  
 Receipt No.: 4800770  
**For BLM Use Only**

\* \$155 per lode mining claim, mill site, or tunnel site; and \$155 for each 20 acres or portion thereof for each placer mining claim.

*UNTIMELY FILED  
POST MARKED 9/3/2020*

**SCANNED**

**United States Department of the Interior**

**Bureau of Land Management**

DIV OF LANDS, MINRLS & ENERGY

ONE N CENTRAL AVE

PHOENIX, AZ 85004 -4427

Phone: 602-417-9200

Receipt

No:

4800770

<b>Transaction #:</b> 4928063	
<b>Date of Transaction:</b> 09/09/2020	
CUSTOMER:	
KELLY S WHITLOCK PO BOX 1117 DRAIN,OR 97435-1117 US	

LINE #	QTY	DESCRIPTION	REMARKS	UNIT PRICE	TOTAL
1	1.00	LOCATABLE MINERALS / MINING CLAIMS-NOT NEW-UNADJUD,ONE AUTH NO. ONLY / MINING CLAIM MONEY RECEIVED CASES: AMC439821/\$1395.00	2021 MAINT/9	- n/a -	1395.00
<b>TOTAL:</b>					<b>\$1,395.00</b>

*RECORDS PROCESS 11/25/20*

PAYMENT INFORMATION					
1	AMOUNT:	1395.00	POSTMARKED:	N/A	
	TYPE:	CHECK	RECEIVED:	09/09/2020	
	CHECK NO:	5736			
	NAME:	WHITLOCK, KELLY S PO BOX 1117 DRAIN OR 97435-1117 US			

REMARKS
PAYMENT IS SHORT \$90

This receipt was generated by the automated BLM Collections and Billing System and is a paper representation of a portion of the official electronic record contained therein.

**NOTICE!!**

**These documents have been scanned!**

**Do not place un-scanned documents beneath this notice!**

**Do not remove this notice from this file!**

GPO Jacket No. 560-102  
Print Order 61540  
Rise Business Services, LLC  
Job=AZ15 5/1/2019



Box Number= AZ15014



Claim Begin-End: AMC439821-AMC439829

6 Location Notices-Amendments and Supporting Documents



AZ15014-8

AMC439776-AMC440076

MINING CLAIM STATUS REPORT

Data Entered: 5 OCT 16

MTP Checked By: [Signature]

GEO Checked By: [Signature]

LEAD SERIAL NUMBER: AMC 439821 thru AMC 439829

NUMBER OF CLAIMS & TYPE:

9 LODE
PLACER
ASSOCIATION PLACER
MILL SITE
TUNNEL SITE

CHARGES:

Location Fee @ \$37 = \$ 333
Processing Fee @ \$20 = \$ 180
Maintenance Fee @ \$155 = \$ 1395
Add'l Maint Fee for Assoc Placer = \$
SUBTOTAL \$
Other Fees \$
Other Fees \$
TOTAL \$ 1,908

TOTAL ACREAGE: Per Claim
(Placer Only)

NUMBER OF LOCATORS:

DOCUMENTS RECEIVED VIA: Over-the-Counter [ ] Mail [X] TIMELY FILED: Yes [X] No [ ]

LEGAL DESCRIPTION: T 22N R 13W SEC 1
T R SEC
T R SEC
T R SEC
T R SEC

BLM [ ] FOREST SERVICE [ ] SUBJ TO PL 359: Yes [ ] No [ ]
WILDERNESS AREA [ ]

SPLIT ESTATE: N/A [ ] SX [ ] PX [ ] OTHER [ ]
SRHA [ ] Was proper Notice filed if located on SHRA Land? Yes [ ] No [ ]

RECONVEYED MINERALS ON BLM LAND REQUIRE OPENING ORDER FROM 1944 TO 1993:
Open to Entry On N/A [ ]

COMMENTS/STATUS: VOID [ ] PARTIALLY VOID [ ] PVT MINERALS [ ] WITHDRAWN LANDS [ ]
OTHER [ ]

[ ] Claimant acknowledges that portions of the following claim(s) site(s) may be void or voidable.

Printed Name of Claimant Signature of Claimant

\*\*\*\*\*FINAL ADJUDICATION\*\*\*\*\*

DATE 6/16/2017 INITIALS PM

AMC 439821

2

FEE# 2016043054

WHEN RECORDED RETURN TO:  
KELLY WHITLOCK  
500 ROCK CREEK RD  
DRAIN OR 97435

OFFICIAL RECORDS  
OF MOHAVE COUNTY  
ROBERT BALLARD,  
COUNTY RECORDER



09/23/2016 08:48 AM Fee: \$10.00

PAGE: 1 of 2

RECEIVED  
BLM RECORDER'S OFFICE

2016 SEP 29 PM 1:29  
PHOENIX, ARIZONA

BLM  
Date  
Stamp

LOCATION NOTICE FOR LODE MINING CLAIM

Amendment BLM Serial # \_\_\_\_\_

NOTICE IS HEREBY GIVEN that the MORNING STAR  
# 1 lode mining claim has been located  
by KELLY WHITLOCK whose current mailing  
address is P.O. Box 1117  
DRAIN, OR 97435

The general course of this claim is West to East and it is situated in MOHAVE  
County, Arizona. This claim is 1500 feet in length and 600 feet in width.

20 Total Claim Acreage. This claim runs from the location monument on which this location notice  
is posted on the centerline of the claim approximately 0 feet in a West direction to the West  
end line and 1500 feet in a East direction to the East end line. This claim is marked by six  
monuments, one at each corner and one at the center of each end line of the claim.

The location monument on which this notice is posted is situated within Section 1, Township 22  
N, Range 13 W, Gila Salt River Base and Meridian, Arizona and this claim encompasses portions  
of the following quarter section(s), section(s), Township(s) and Range(s) NW1/4 + NE1/4 of  
section 1, T22N, R13W

Gila Salt River Base and Meridian, Arizona.

The locality of this claim with reference to some natural object or permanent monument and additional information  
(if any) concerning its locality are as follows: See attached map

\_\_\_\_\_ The above information is shown on the attached map.

DATED AND POSTED on the ground this 1st day of September, 2016.

LOCATOR(s)  AGENT

Print Name(s) Richard Cummings, Kelly Whitlock

Signature(s) R.C. Cummings, Kelly Whitlock

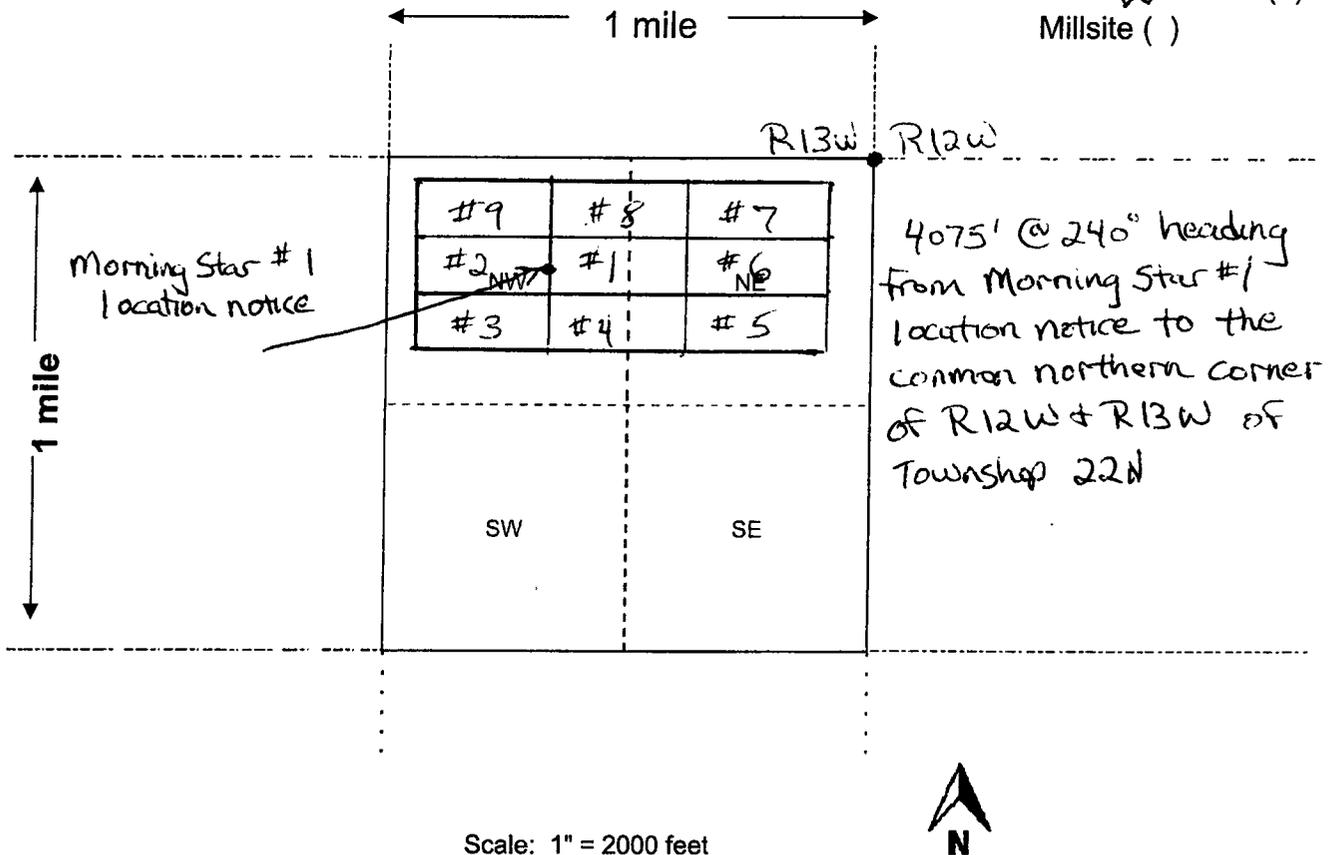
Form MCF100  
Revised July 2014

AHC439821

RECEIVED  
 BLM AZ STATE OFFICE  
 2016 SEP 29 PM 1:29  
 PHOENIX, ARIZONA

**MINING CLAIM MAP**

Lode (X) Placer ( )  
 Millsite ( )



AHC139821

- The above map depicts the MORNING STAR #1 mining claim, which is located in Section (s) 1, Township 22 N, Range 13 W, Gila and Salt River Base and Meridian, MOHAVE County, Arizona. Total claim acreage is 20
- The type of corner and location monuments used are as follows: 4 tall planned 2' x 3" posts
- The bearings and distances in degrees and feet between claim corners and to a public land survey monument are as depicted on the map.
- If the claim is a placer or millsite claim with exterior limits conforming to legal subdivisions of the public survey, provide a legal description of the claim \_\_\_\_\_

Form MCF100a  
 Revised July 2014

2/2/2016

FEE# 2016043055

WHEN RECORDED RETURN TO:  
KELLY WHITLOCK  
500 ROCK CREEK RD  
DRAIN OR 97435

OFFICIAL RECORDS  
OF MOHAVE COUNTY  
ROBERT BALLARD,  
COUNTY RECORDER



09/23/2016 08:48 AM Fee: \$10.00

PAGE: 1 of 2

LOCATION NOTICE FOR LODE MINING CLAIM

Amendment BLM Serial # \_\_\_\_\_

NOTICE IS HEREBY GIVEN that the MORNING STAR  
# 2 lode mining claim has been located  
by KELLY WHITLOCK whose current mailing  
address is P.O. BOX 1117  
DRAIN, OR 97435

RECEIVED BLM 7 OFFICE PHOENIX, ARIZONA	2016 SEP 29 PM 1:29
	BLM Date Stamp

The general course of this claim is West to East and it is situated in MOHAVE County, Arizona. This claim is 1500 feet in length and 600 feet in width.

20 Total Claim Acreage. This claim runs from the location monument on which this location notice is posted on the centerline of the claim approximately 0 feet in a West direction to the West end line and 1500 feet in a East direction to the East end line. This claim is marked by six monuments, one at each corner and one at the center of each end line of the claim.

The location monument on which this notice is posted is situated within Section 1, Township 22 N, Range 13 W, Gila Salt River Base and Meridian, Arizona and this claim encompasses portions of the following quarter section(s), section(s), Township(s) and Range(s) NW 1/4 of Section 1, T22N, R13W

Gila Salt River Base and Meridian, Arizona.

The locality of this claim with reference to some natural object or permanent monument and additional information (if any) concerning its locality are as follows: See map

\_\_\_\_\_ The above information is shown on the attached map.

DATED AND POSTED on the ground this 1st day of September, 2016.

LOCATOR(s)  AGENT

Print Name(s) Richard Cummings, Kelly Whitlock  
Signature(s) R. Cummings, Kelly Whitlock

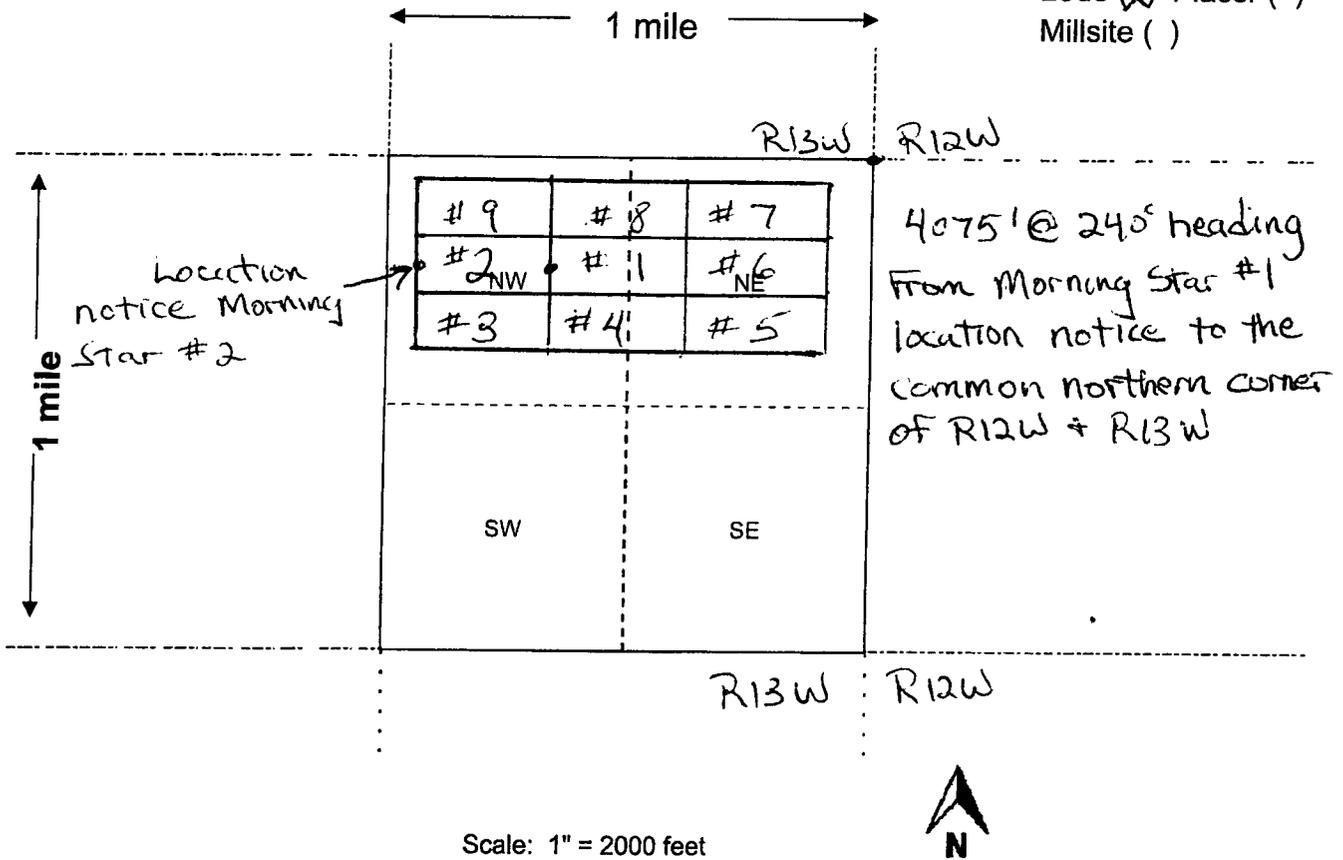
Form MCF100  
Revised July 2014

AMC439822

RECEIVED  
 BLM AT THE OFFICE  
 PHOENIX, ARIZONA  
 2016 SEP 29 PM 1:28

Lode (X) Placer ( )  
 Millsite ( )

**MINING CLAIM MAP**



AHC 439822

- The above map depicts the MORNING STAR #2 mining claim, which is located in Section (s) 1, Township 22 N, Range 13 W, Gila and Salt River Base and Meridian, MOHAVE County, Arizona. Total claim acreage is 20
- The type of corner and location monuments used are as follows: 4' tall planed 2" x 2" posts
- The bearings and distances in degrees and feet between claim corners and to a public land survey monument are as depicted on the map.
- If the claim is a placer or millsite claim with exterior limits conforming to legal subdivisions of the public survey, provide a legal description of the claim \_\_\_\_\_

2/2/16

FEE# 2016043056

OFFICIAL RECORDS OF MOHAVE COUNTY ROBERT BALLARD, COUNTY RECORDER



09/23/2016 08:48 AM Fee: \$10.00

PAGE: 1 of 2

WHEN RECORDED RETURN TO: KELLY WHITLOCK 500 ROCK CREEK RD DRAIN OR 97435

LOCATION NOTICE FOR LODE MINING CLAIM

Amendment BLM Serial #

NOTICE IS HEREBY GIVEN that the MORNING STAR #3 lode mining claim has been located by KELLY WHITLOCK whose current mailing address is P.O. Box 1117 DRAIN, OR 97435

RECEIVED SEP 29 PM 1:29 BLM Date Stamp

The general course of this claim is West to East and it is situated in Mohave County, Arizona. This claim is 1500 feet in length and 600 feet in width.

20 Total Claim Acreage. This claim runs from the location monument on which this location notice is posted on the centerline of the claim approximately 0 feet in a West direction to the West end line and 1500 feet in a East direction to the East end line. This claim is marked by six monuments, one at each corner and one at the center of each end line of the claim.

The location monument on which this notice is posted is situated within Section 1, Township 22 N, Range 13 W, Gila Salt River Base and Meridian, Arizona and this claim encompasses portions of the following quarter section(s), section(s), Township(s) and Range(s) NW 1/4 of Section 1, T22N, R13W

Gila Salt River Base and Meridian, Arizona.

The locality of this claim with reference to some natural object or permanent monument and additional information (if any) concerning its locality are as follows: See attached map

The above information is shown on the attached map.

DATED AND POSTED on the ground this 1st day of September, 2016.

LOCATOR(s) AGENT

Print Name(s) Richard Cummings, Kelly Whitlock Signature(s) R.O. Cummings, Kelly Whitlock

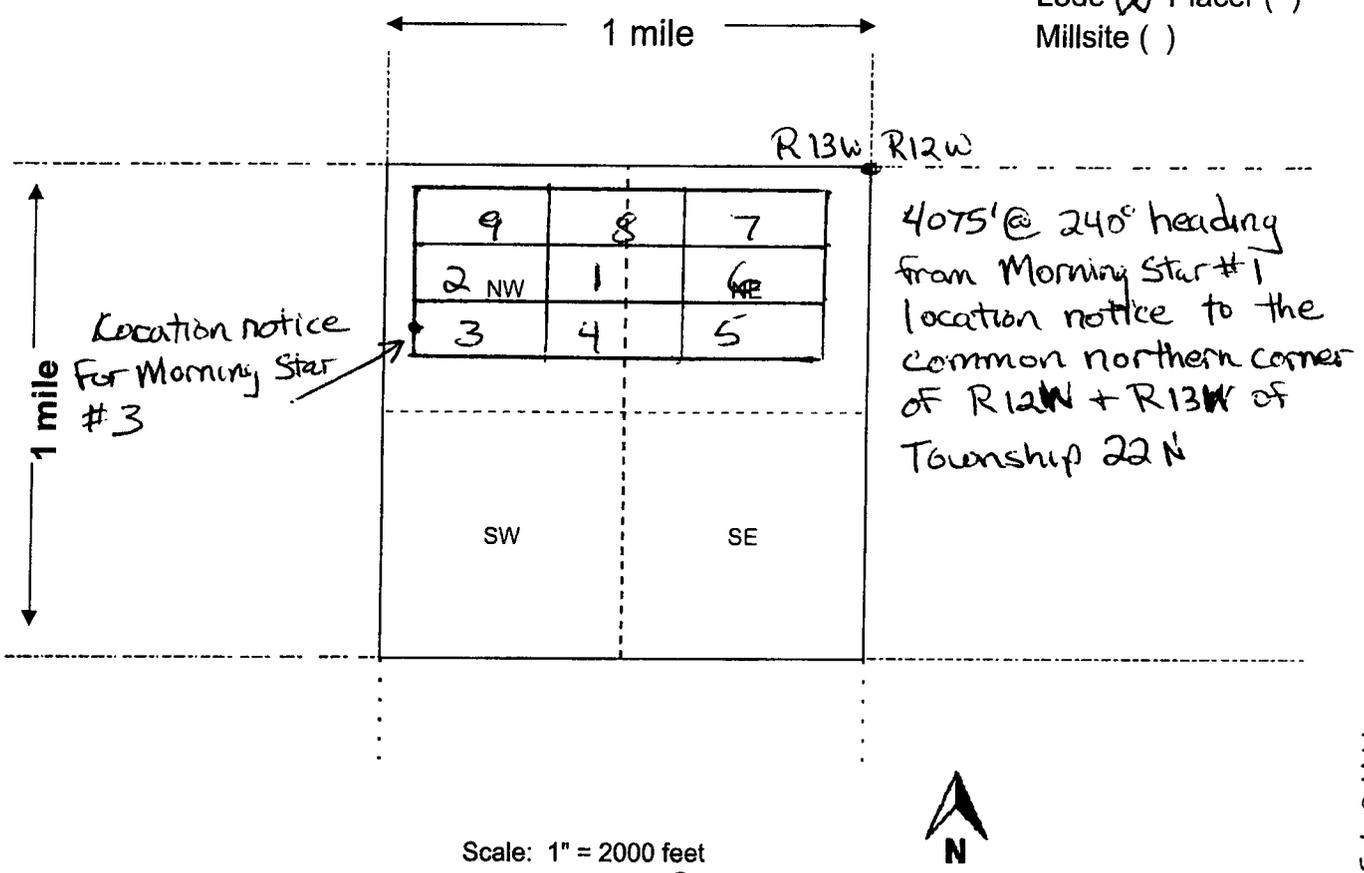
Form MCF100 Revised July 2014

AN0439823

RECORDED  
 2018 SEP 29 PM 1:29  
 PHOENIX, ARIZONA

**MINING CLAIM MAP**

Lode (X) Placer ( )  
 Millsite ( )



AHC139823

- The above map depicts the MORNING STAR #3 mining claim, which is located in Section (s) 1, Township 22 N, Range 13 W, Gila and Salt River Base and Meridian, MOHAVE County, Arizona. Total claim acreage is 20
- The type of corner and location monuments used are as follows: 4' tall plated 3" x 3" posts
- The bearings and distances in degrees and feet between claim corners and to a public land survey monument are as depicted on the map.
- If the claim is a placer or millsite claim with exterior limits conforming to legal subdivisions of the public survey, provide a legal description of the claim \_\_\_\_\_

*Handwritten initials*

**FEE# 2016043057**

OFFICIAL RECORDS  
OF MOHAVE COUNTY  
ROBERT BALLARD,  
COUNTY RECORDER



09/23/2016 08:48 AM Fee: \$10.00

PAGE: 1 of 2

WHEN RECORDED RETURN TO:  
KELLY WHITLOCK  
500 ROCK CREEK RD  
DRAIN OR 97435

**LOCATION NOTICE FOR LODE MINING CLAIM**

Amendment BLM Serial # \_\_\_\_\_

NOTICE IS HEREBY GIVEN that the MORNING STAR  
# 4 lode mining claim has been located  
by KELLY WHITLOCK whose current mailing  
address is P.O. BOX 1117  
DRAIN, OR 97435

RECEIVED  
2016 SEP 29 PM 1:30  
PHOENIX, ARIZONA  
BLM  
Date  
Stamp

The general course of this claim is West to East and it is situated in MOHAVE  
County, Arizona. This claim is 1500 feet in length and 600 feet in width.

20 Total Claim Acreage. This claim runs from the location monument on which this location notice  
is posted on the centerline of the claim approximately 0 feet in a West direction to the West  
end line and 1500 feet in a East direction to the East end line. This claim is marked by six  
monuments, one at each corner and one at the center of each end line of the claim.

The location monument on which this notice is posted is situated within Section 1, Township 22  
N, Range 13 W, Gila Salt River Base and Meridian, Arizona and this claim encompasses portions  
of the following quarter section(s), section(s), Township(s) and Range(s) NW 1/4 + NE 1/4 of  
section 1, T22N, R13W

Gila Salt River Base and Meridian, Arizona.

The locality of this claim with reference to some natural object or permanent monument and additional information  
(if any) concerning its locality are as follows: See attached map

\_\_\_\_\_ The above information is shown on the attached map.

DATED AND POSTED on the ground this 1st day of September, 2016.

LOCATOR(s)  AGENT

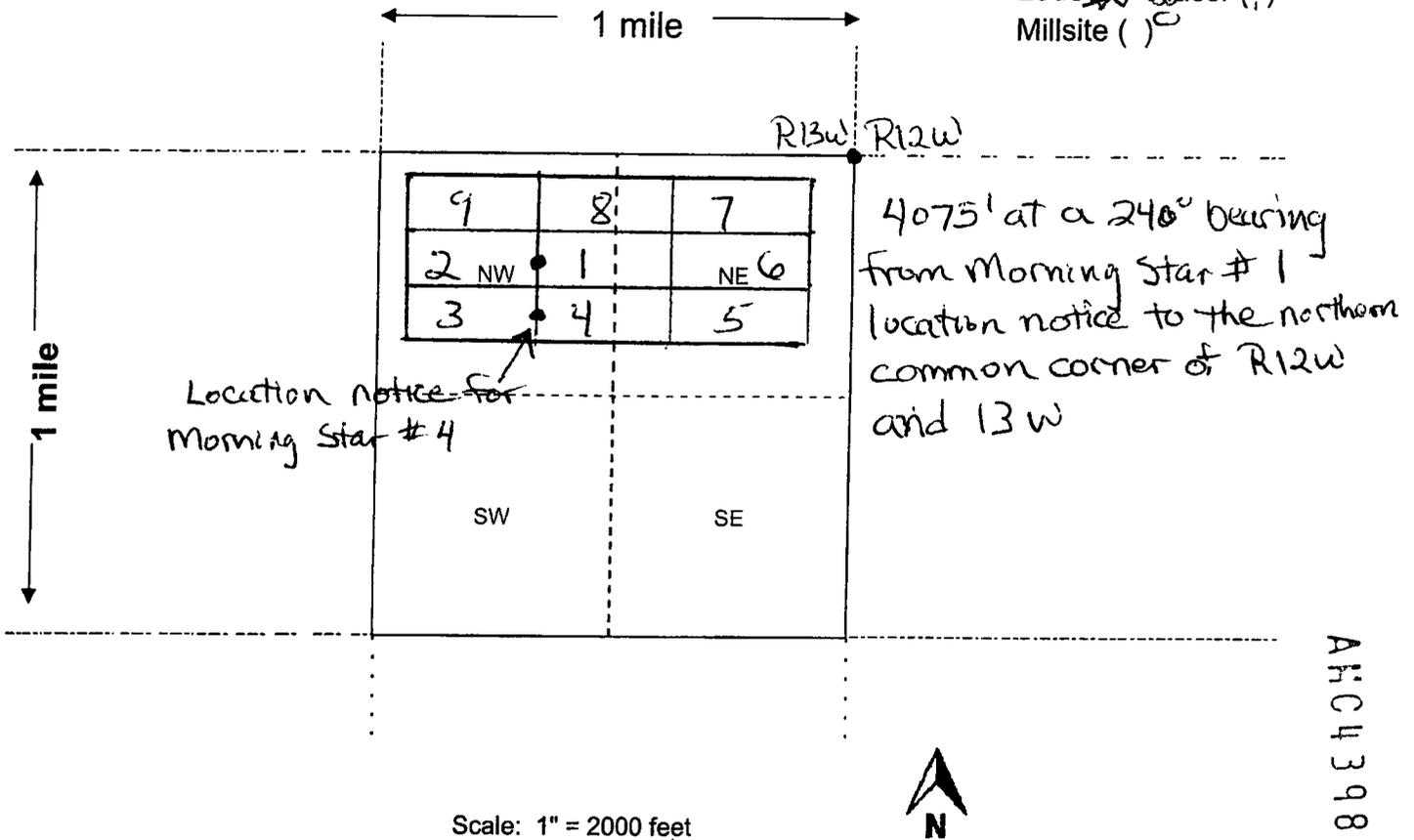
Print Name(s) Richard Cummings, Kelly Whitlock  
Signature(s) R.O. Cummings, Kelly Whitlock

Form MCF100  
Revised July 2014

AHCH 39824

RECEIVED  
 2016 SEP 29 PM 1:30  
 PHOENIX, ARIZONA  
 LIMA  
 LODE (X) Placer ( )  
 Millsite ( )

**MINING CLAIM MAP**



AHC439824

- The above map depicts the MORNING STAR # 4 mining claim, which is located in Section (s) 1, Township 22 N, Range 13 W, Gila and Salt River Base and Meridian, MOHAVE County, Arizona. Total claim acreage is 20
- The type of corner and location monuments used are as follows: 4' full planned 3" x 3" posts
- The bearings and distances in degrees and feet between claim corners and to a public land survey monument are as depicted on the map.
- If the claim is a placer or millsite claim with exterior limits conforming to legal subdivisions of the public survey, provide a legal description of the claim \_\_\_\_\_

**Form MCF100a**  
Revised July 2014

J.F. Fisher

FEE# 2016043058

OFFICIAL RECORDS OF MOHAVE COUNTY ROBERT BALLARD, COUNTY RECORDER



09/23/2016 08:48 AM Fee: \$10.00

PAGE: 1 of 2

WHEN RECORDED RETURN TO: KELLY WHITLOCK 500 ROCK CREEK RD DRAIN OR 97435

LOCATION NOTICE FOR LODE MINING CLAIM

Amendment BLM Serial #

NOTICE IS HEREBY GIVEN that the MORNING STAR #5 lode mining claim has been located by KELLY WHITLOCK whose current mailing address is P.O. Box 1117 DRAIN, OR 97435

RECEIVED SEP 22 2016 1:30 PM BLM

RECEIVED

The general course of this claim is West to East and it is situated in MOHAVE County, Arizona. This claim is 1500 feet in length and 600 feet in width.

20 Total Claim Acreage. This claim runs from the location monument on which this location notice is posted on the centerline of the claim approximately 0 feet in a West direction to the West end line and 1500 feet in a East direction to the East end line. This claim is marked by six monuments, one at each corner and one at the center of each end line of the claim.

The location monument on which this notice is posted is situated within Section 1, Township 22 N, Range 13 W, Gila Salt River Base and Meridian, Arizona and this claim encompasses portions of the following quarter section(s), section(s), Township(s) and Range(s) NE 1/4 of Section 1, T22N, R13W

Gila Salt River Base and Meridian, Arizona.

The locality of this claim with reference to some natural object or permanent monument and additional information (if any) concerning its locality are as follows: See attached map

The above information is shown on the attached map.

DATED AND POSTED on the ground this 1st day of September, 2016.

LOCATOR(s) AGENT

Print Name(s) Richard Cummings, Kelly Whitlock Signature(s) R.C. Cummings, Kelly Whitlock

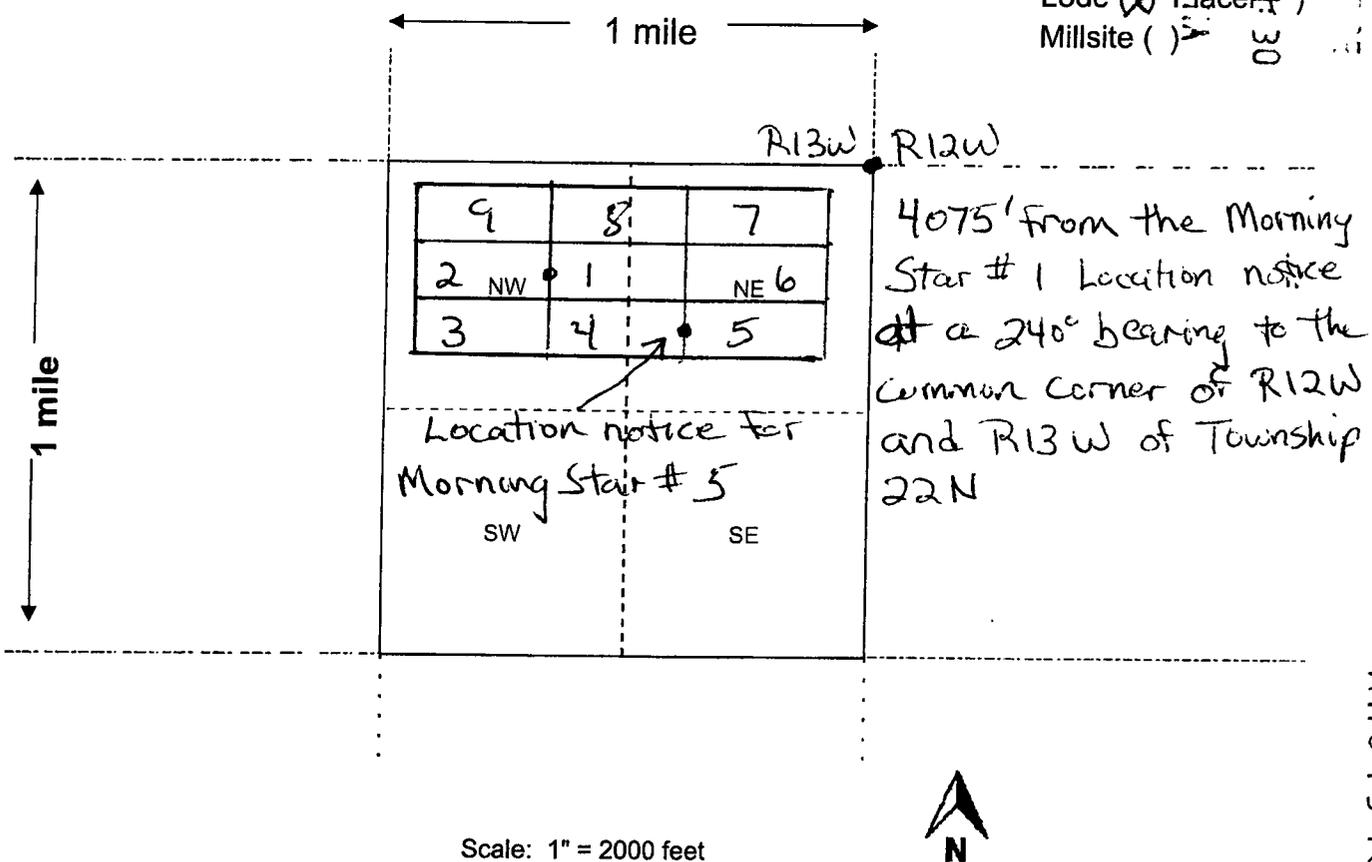
Form MCF100 Revised July 2014

AHC439825

RECORDED  
ELIMATED

2016 SEP 29 PM 30  
PHOENIX, ARIZONA

### MINING CLAIM MAP



AHCH39825

1. The above map depicts the MORNING STAR #5 mining claim, which is located in Section (s) 1, Township 22 N, Range 13 W, Gila and Salt River Base and Meridian, MOHAVE County, Arizona. Total claim acreage is 20
2. The type of corner and location monuments used are as follows: 4' tall galvanized 2" x 2' posts
3. The bearings and distances in degrees and feet between claim corners and to a public land survey monument are as depicted on the map.
4. If the claim is a placer or millsite claim with exterior limits conforming to legal subdivisions of the public survey, provide a legal description of the claim \_\_\_\_\_

Form MCF100a  
Revised July 2014

J E Gaskin

FEE# 2016043059

WHEN RECORDED RETURN TO:  
KELLY WHITLOCK  
500 ROCK CREEK RD  
DRAIN OR 97435

OFFICIAL RECORDS  
OF MOHAVE COUNTY  
ROBERT BALLARD,  
COUNTY RECORDER



09/23/2016 08:48 AM Fee: \$10.00

PAGE: 1 of 2

LOCATION NOTICE FOR LODE MINING CLAIM

Amendment BLM Serial # \_\_\_\_\_

NOTICE IS HEREBY GIVEN that the MORNING STAR  
# 6 lode mining claim has been located  
by KELLY WHITLOCK whose current mailing  
address is P.O. BOX 1117  
DRAIN, OR 97435

BLM  
Date  
Stamp

2016 SEP 22 PM 1:30  
RECEIVED

RECEIVED

AHC439826

The general course of this claim is West to East and it is situated in MOHAVE  
County, Arizona. This claim is 1500 feet in length and 600 feet in width.

20 Total Claim Acreage. This claim runs from the location monument on which this location notice  
is posted on the centerline of the claim approximately 0 feet in a West direction to the West  
end line and 1500 feet in a East direction to the East end line. This claim is marked by six  
monuments, one at each corner and one at the center of each end line of the claim.

The location monument on which this notice is posted is situated within Section 1, Township 22  
N, Range 13 W, Gila Salt River Base and Meridian, Arizona and this claim encompasses portions  
of the following quarter section(s), section(s), Township(s) and Range(s) NE 1/4 of Section 1,  
T22N, R13W

Gila Salt River Base and Meridian, Arizona.

The locality of this claim with reference to some natural object or permanent monument and additional information  
(if any) concerning its locality are as follows: See Map

\_\_\_\_\_ The above information is shown on the attached map.

DATED AND POSTED on the ground this 1<sup>st</sup> day of September, 2016.

LOCATOR(s)  AGENT

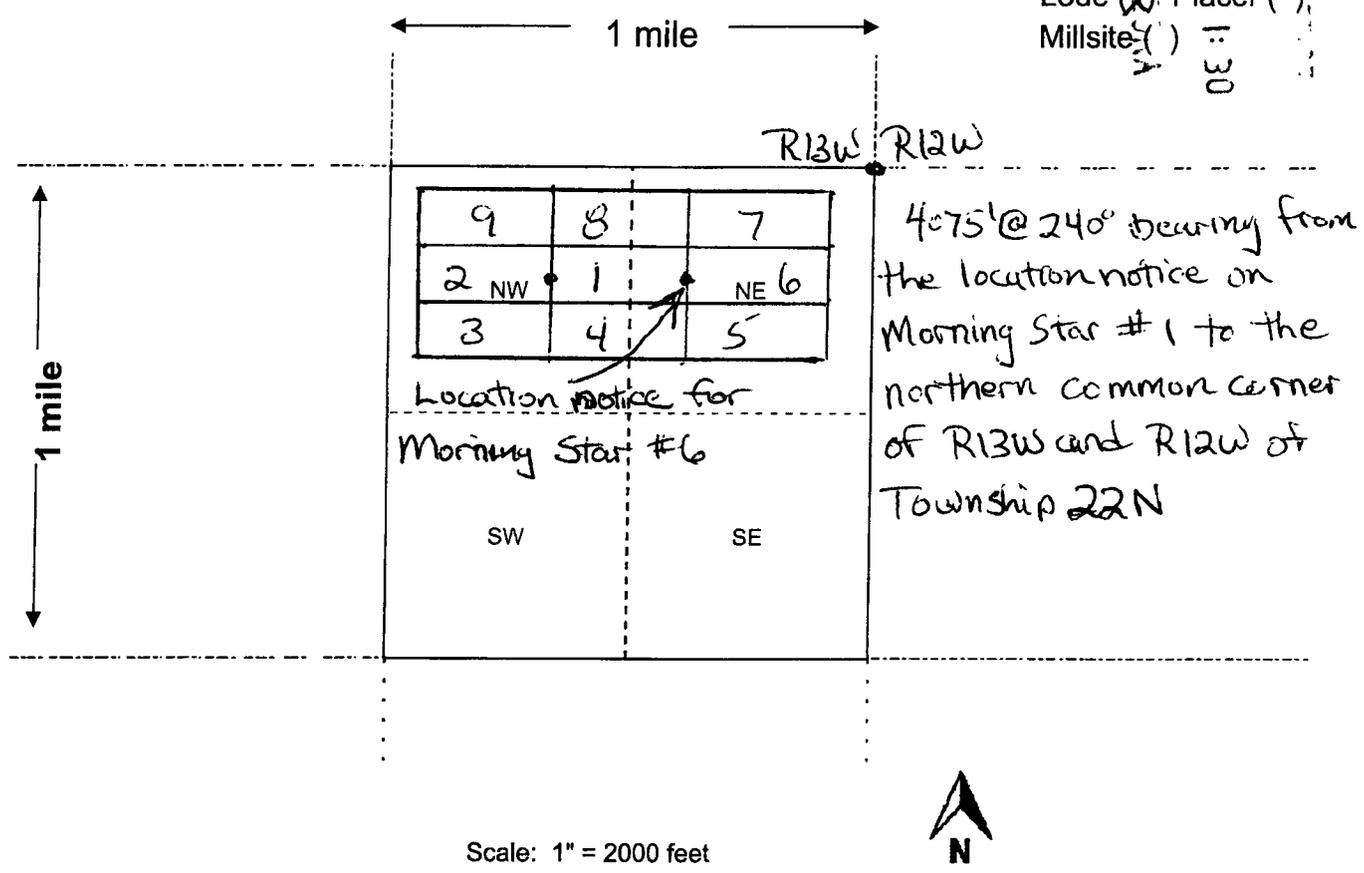
Print Name(s) Richard Cummings, Kelly Whitlock

Signature(s) R. Cummings, Kelly Whitlock

Form MCF100  
Revised July 2014

2016 SEP 29 1:30  
 PHOENIX, AZ  
 Lode (X) Placer ( ),  
 Millsite ( )

**MINING CLAIM MAP**



AH C 4 3 9 8 2 6

Scale: 1" = 2000 feet

1. The above map depicts the MORNING STAR #6 mining claim, which is located in Section (s) 1, Township 22 N, Range 13 W, Gila and Salt River Base and Meridian, MOHAVE County, Arizona. Total claim acreage is 20

2. The type of corner and location monuments used are as follows: 4" full pipes 3" x 3" posts

3. The bearings and distances in degrees and feet between claim corners and to a public land survey monument are as depicted on the map.

4. If the claim is a placer or millsite claim with exterior limits conforming to legal subdivisions of the public survey, provide a legal description of the claim \_\_\_\_\_

2 E  
Faden

WHEN RECORDED MAIL TO:  
KELLY WHITLOCK  
500 ROCK CREEK RD  
DRAIN OR 97435

  
**FEE# 2016043060**

OFFICIAL RECORDS  
OF MOHAVE COUNTY  
ROBERT BALLARD,  
COUNTY RECORDER



09/23/2016 08:48 AM Fee: \$10.00

PAGE: 1 of 2

**LOCATION NOTICE FOR LODE MINING CLAIM**

Amendment BLM Serial # \_\_\_\_\_

NOTICE IS HEREBY GIVEN that the MORNING STAR  
# 7 lode mining claim has been located  
by KELLY WHITLOCK whose current mailing  
address is P.O. Box 1117  
DRAIN, OR 97435

RECEIVED  
BLM AZ  
2016 SEP 29 PM 1:30  
BLM Date Stamp

The general course of this claim is West to East and it is situated in MOHAVE  
County, Arizona. This claim is 1500 feet in length and 600 feet in width.

20 Total Claim Acreage. This claim runs from the location monument on which this location notice  
is posted on the centerline of the claim approximately 0 feet in a West direction to the West  
end line and 1500 feet in a East direction to the East end line. This claim is marked by six  
monuments, one at each corner and one at the center of each end line of the claim.

The location monument on which this notice is posted is situated within Section 1, Township 22  
N, Range 13 W, Gila Salt River Base and Meridian, Arizona and this claim encompasses portions  
of the following quarter section(s), section(s), Township(s) and Range(s) NE 1/4 of Section 1,  
T22N, R13W.

Gila Salt River Base and Meridian, Arizona.

The locality of this claim with reference to some natural object or permanent monument and additional information  
(if any) concerning its locality are as follows: See Map

\_\_\_\_\_ The above information is shown on the attached map.

DATED AND POSTED on the ground this 1st day of September, 2016.

LOCATOR(s)  AGENT

Print Name(s) Richard Cummings, Kelly Whitlock

Signature(s) R.C. Cummings, Kelly Whitlock

Form MCF100  
Revised July 2014

AH C 4 3 9 8 2 7

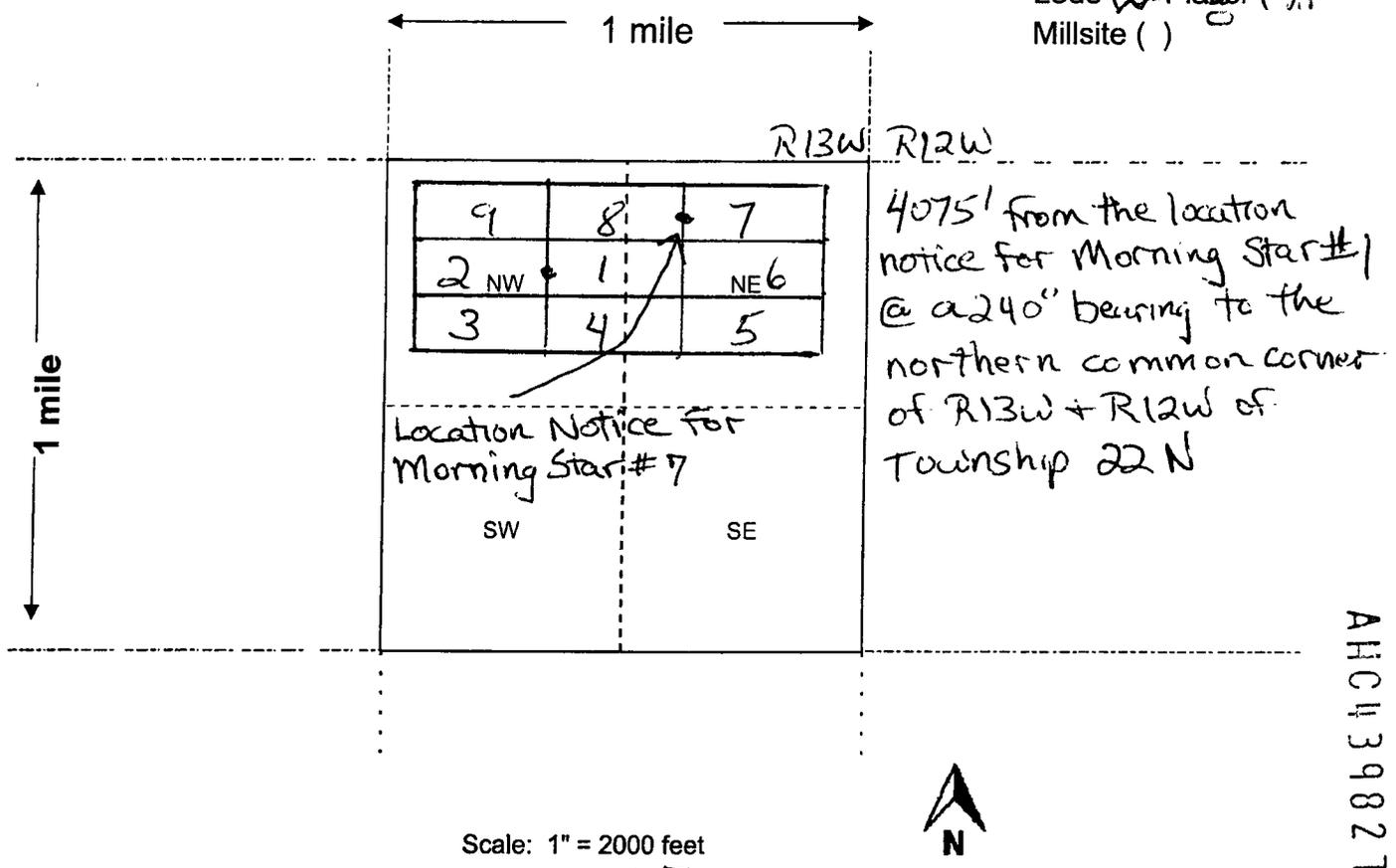
RECEIVED  
L11/17/14

2016 SEP 29 PM 1:00

PROCESSED

Lode (X) Placer ( )  
Millsite ( )

### MINING CLAIM MAP



AHC 439821

- The above map depicts the MORNING STAR #7 mining claim, which is located in Section (s) 1, Township 22 N, Range 13 W, Gila and Salt River Base and Meridian, MOHAVE County, Arizona. Total claim acreage is 20
- The type of corner and location monuments used are as follows: 4' tall pilared 3" X 3" posts
- The bearings and distances in degrees and feet between claim corners and to a public land survey monument are as depicted on the map.
- If the claim is a placer or millsite claim with exterior limits conforming to legal subdivisions of the public survey, provide a legal description of the claim \_\_\_\_\_

Form MCF100a  
Revised July 2014

J E  
Fisher

FEE# 2016043061

WHEN RECORDED MAIL TO:  
KELLY WHITLOCK  
500 ROCK CREEK RD  
DRAIN OR 97435

OFFICIAL RECORDS  
OF MOHAVE COUNTY  
ROBERT BALLARD,  
COUNTY RECORDER



09/23/2016 08:48 AM Fee: \$10.00

PAGE: 1 of 2

LOCATION NOTICE FOR LODE MINING CLAIM

Amendment BLM Serial # \_\_\_\_\_

NOTICE IS HEREBY GIVEN that the MORNING STAR  
#8 lode mining claim has been located  
by KELLY WHITLOCK whose current mailing  
address is P.O. Box 1117  
DRAIN, OR 97435

BLM Date Stamp	2016 SEP 29 PM 1:30 PHOENIX, ARIZONA	RECEIVED
----------------------	---	----------

The general course of this claim is West to East and it is situated in MOHAVE  
County, Arizona. This claim is 1500 feet in length and 600 feet in width.

20 Total Claim Acreage. This claim runs from the location monument on which this location notice  
is posted on the centerline of the claim approximately 0 feet in a West direction to the West  
end line and 1500 feet in a East direction to the East end line. This claim is marked by six  
monuments, one at each corner and one at the center of each end line of the claim.

The location monument on which this notice is posted is situated within Section 1, Township 22  
N, Range 13 W, Gila Salt River Base and Meridian, Arizona and this claim encompasses portions  
of the following quarter section(s), section(s), Township(s) and Range(s) NW 1/4 + NE 1/4 of  
Section 1, T22N, R13W  
Gila Salt River Base and Meridian, Arizona.

The locality of this claim with reference to some natural object or permanent monument and additional information  
(if any) concerning its locality are as follows: See Map

\_\_\_\_\_ The above information is shown on the attached map.

DATED AND POSTED on the ground this 1st day of September, 2016.

LOCATOR(s)  AGENT

Print Name(s) Richard Cummings, Kelly Whitlock

Signature(s) R. O. Cummings, Kelly Whitlock

Form MCF100  
Revised July 2014

AHC1439828

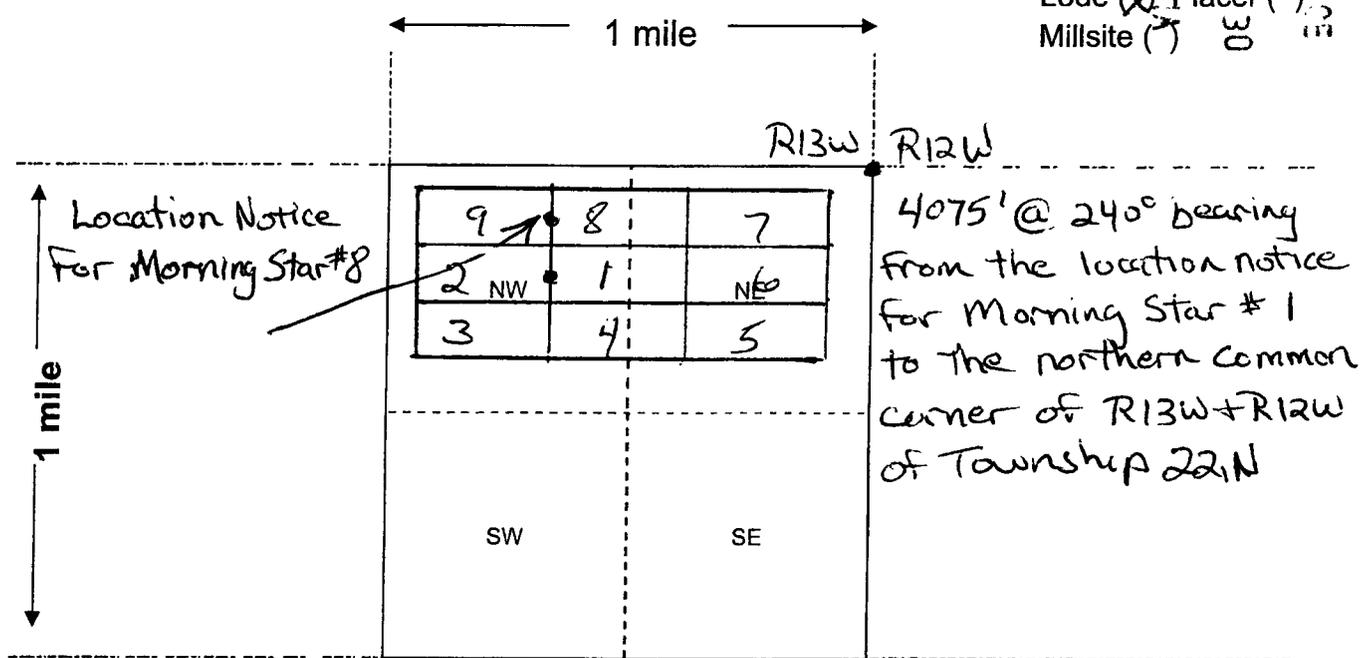
RECEIVED  
LHM 27 2016

2016 SEP 29 PM 1:30

MINING CLAIM MAP

Lode (X) Placer ( )  
Millsite (\*)

MINING CLAIM MAP



Scale: 1" = 2000 feet

- The above map depicts the MORNING STAR # 8 mining claim, which is located in Section (s) 1, Township 22 N, Range 13 W, Gila and Salt River Base and Meridian, MOHAVE County, Arizona. Total claim acreage is .20
- The type of corner and location monuments used are as follows: 4" tall planes & 3" posts
- The bearings and distances in degrees and feet between claim corners and to a public land survey monument are as depicted on the map.
- If the claim is a placer or millsite claim with exterior limits conforming to legal subdivisions of the public survey, provide a legal description of the claim \_\_\_\_\_

AHC439828

2 E  
Feeder



FEE# 2016043062

WHEN RECORDED MAIL TO:  
KELLY WHITLOCK  
500 ROCK CREEK RD  
DRAIN OR 97435

OFFICIAL RECORDS  
OF MOHAVE COUNTY  
ROBERT BALLARD,  
COUNTY RECORDER



09/23/2016 08:48 AM Fee: \$10.00

PAGE: 1 of 2

LOCATION NOTICE FOR LODE MINING CLAIM

Amendment BLM Serial # \_\_\_\_\_

NOTICE IS HEREBY GIVEN that the MORNING STAR  
# 9 lode mining claim has been located  
by KELLY WHITLOCK whose current mailing  
address is P.O. BOX 1117  
DRAIN, OR 97435

BLM Date Stamp	2016 SEP 29 PM 1:30	DATA
----------------------	---------------------	------

RECORDED

The general course of this claim is West to East and it is situated in MOHAVE  
County, Arizona. This claim is 1500 feet in length and 600 feet in width.

20 Total Claim Acreage. This claim runs from the location monument on which this location notice  
is posted on the centerline of the claim approximately 0 feet in a West direction to the West  
end line and 1500 feet in a East direction to the East end line. This claim is marked by six  
monuments, one at each corner and one at the center of each end line of the claim.

The location monument on which this notice is posted is situated within Section 1, Township 22  
N, Range 13 W, Gila Salt River Base and Meridian, Arizona and this claim encompasses portions  
of the following quarter section(s), section(s), Township(s) and Range(s) NW 1/4 of Section 1  
T22N, R13W

Gila Salt River Base and Meridian, Arizona.

The locality of this claim with reference to some natural object or permanent monument and additional information  
(if any) concerning its locality are as follows: See Map

\_\_\_\_\_ The above information is shown on the attached map.

DATED AND POSTED on the ground this 1st day of September, 2016.

LOCATOR(s)  AGENT

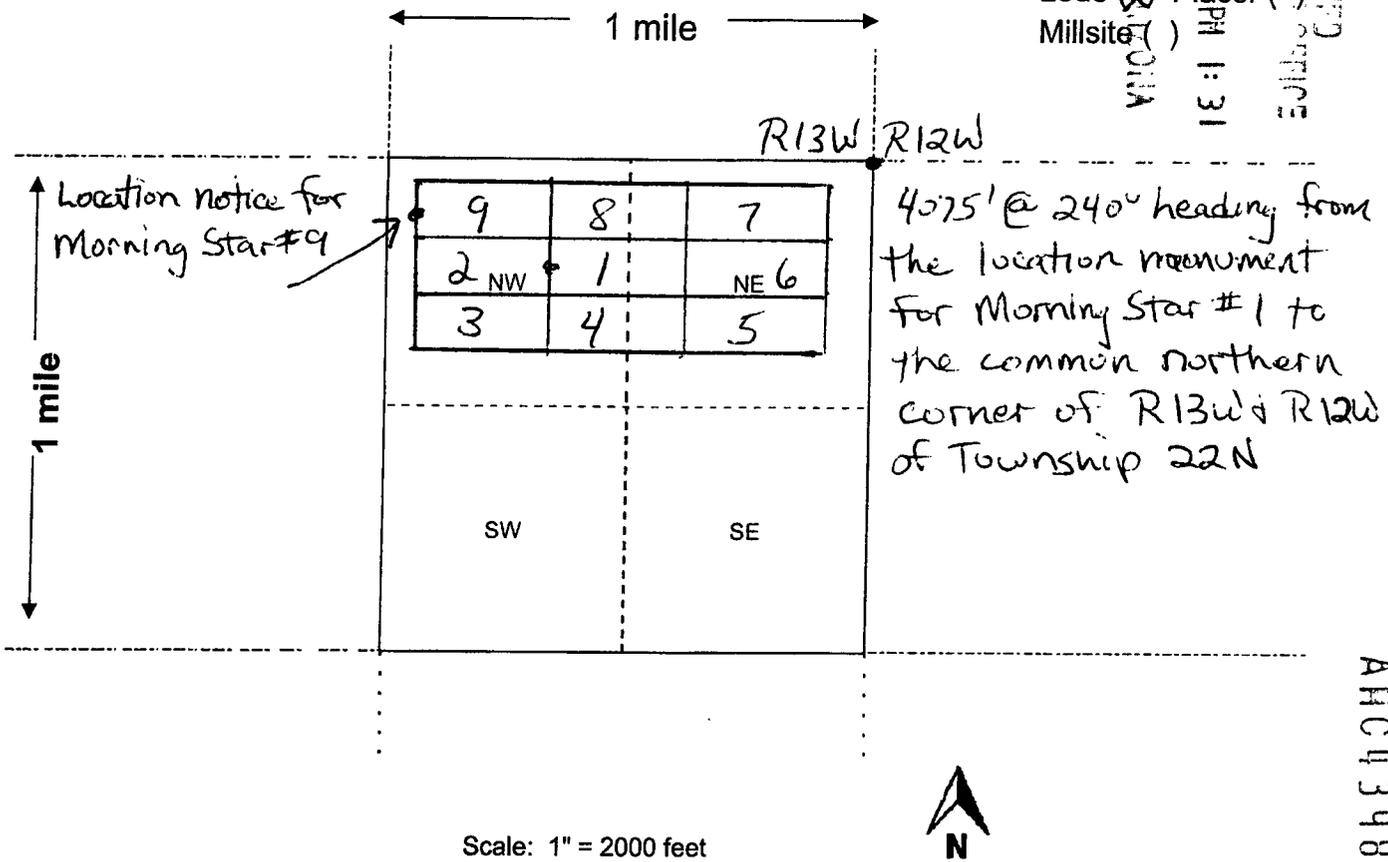
Print Name(s) Richard Cummings, Kelly Whitlock

Signature(s) [Handwritten Signatures]

Form MCF100  
Revised July 2014

AHCH39829

**MINING CLAIM MAP**



RECEIVED  
 CLAIMS OFFICE  
 2016 SEP 29 PM 1:31  
 Phoenix, AZ 85014  
 Lode (X) Placer ( )  
 Millsite ( )

Scale: 1" = 2000 feet



AH439829

1. The above map depicts the MORNING STAR # 9 mining claim, which is located in Section (s) 1, Township 22 N, Range 13 W, Gila and Salt River Base and Meridian, MOHAVE County, Arizona. Total claim acreage is 20
2. The type of corner and location monuments used are as follows: 4' tall planed 2" X 2" posts
3. The bearings and distances in degrees and feet between claim corners and to a public land survey monument are as depicted on the map.
4. If the claim is a placer or millsite claim with exterior limits conforming to legal subdivisions of the public survey, provide a legal description of the claim \_\_\_\_\_

Form MCF100a  
Revised July 2014

Input Parameters for Geographic Report with Land

System Id = CR

Admin State = AZ

Geo State =

Casetype Begins With

Case Disp Txt = AUTHORIZED, CANCELLED, EXPIRED, PENDING, REJECTED, RELINQUISHED, WITHDRAWN

Mer Twp Rng =

Section =

Mtrs = 14 0220N 0130W 001, 14 0220N 0130W 999

Commodity =

Commodity Txt =

Pending Org =

Pend Org Decode =

Total Rows Returned: 1

RUN TIME: 12:58 PM

UNITED STATES DEPARTMENT OF INTERIOR  
BUREAU OF LAND MANAGEMENT  
GEOGRAPHIC REPORT WITH LAND  
Sorted by Serial Number

RUN DATE: 10/05/2016  
Page 1 of 1

Adm State: AZ

Serial Number: AZA 035510  
Total Case Acres: 0.100

<u>Casetype</u>	<u>Case Disp</u>	<u>14</u>	<u>0220N</u>	<u>0130W</u>	<u>Sect</u>	<u>Sur Typ</u>	<u>Sur Num</u>	<u>Suff</u>	<u>Subdivision</u>	<u>Act Pend</u>
380913	AUTHORIZED				001	ALIQ			NE;	

